Thursday, June 20, 2024

10:00 am.

1.



# SUBDIVISION AUTHORITY AGENDA

# **MEETING NO. 25**

## ADOPTION OF AGENDA

### RECOMMENDATION

That the Subdivision Authority Agenda for the June 20, 2024 meeting be adopted.

## 2. ADOPTION OF MINUTES

#### RECOMMENDATION

That the Subdivision Authority Minutes for the June 13, 2024 meeting be adopted.

3.	OLD BUSINESS	
4.	NEW BUSINESS	
1.	LDA24-0109	Tentative plan of subdivision to create 62 residential lots, one (1) Municipal
	434650293-001	Reserve lot, one (1) Environmental Reserve lot, and one (1) Public Utility Lot from
		Lot 1, Block 1, Plan 162 2688, located east of Meridian Street and south of 161
		Avenue NE; QUARRY RIDGE
2.	LDA24-0128	Tentative plan of subdivision to create 111 residential lots from Lot 2, Block 1,
	502325777-001	Plan 182 2720 located south of Edgemont Boulevard and east of Winterburn Road
		NW; EDGEMONT
3.	LDA24-0164	Tentative plan of subdivision to create 47 residential lots, and one (1) Municipal
	489854081-001	Reserve lot from Lot 200, Block A, Plan 2322155, located south of Maskekosihk
		Trail and west of 215 Street NW; STILLWATER
4.	LDA24-0147	Tentative plan of subdivision to create one (1) additional residential lot from Lot
	505351541-001	21A, Block 4, Plan 012 4010, located north of 69 Avenue NW and east of 95 Street
		NW; HAZELDEAN
5.	LDA24-0169	Tentative plan of subdivision to create one (1) additional residential lot from Lot
	508152392-001	425, Block 8, Plan 7540 AH, located north of 108 Avenue NW and west of 108
		Street NW; CENTRAL MCDOUGALL
6.	LDA24-0171	Tentative plan of subdivision to create one (1) additional residential lot from Lot
	508160349-001	31, Block 1, Plan 1275 HW, located south of 76 Avenue NW and west of 116
		Street NW; BELGRAVIA

7.	LDA24-0187	Tentative plan of subdivision to create separate titles for a semi-detached dwelling
	509592405-001	on Lot 10, Block 54, Plan 4439 HW, located north of 109A Avenue NW and east
		of 122 Street NW; WESTMOUNT
8.	LDA24-0192	Tentative plan of subdivision to create separate titles for a semi-detached dwelling
	509324122-001	on Lot 30, Block 2, Plan 2947 HW, located north of 93 Avenue NW and east of 86
		Street NW; STRATHEARN
9.	LDA24-0196	Tentative plan of subdivision to create separate titles for a semi-detached dwelling
	507577916-001	on Lot 26, Block 21, Plan 2609 HW, located north of 62 Avenue NW and west of
		109a Street NW; PARKALLEN
10.	LDA24-0203	Tentative plan of subdivision to create separate titles for a semi-detached dwelling
	510557756-001	from Lot 20, Block 48, Plan 4549 AQ, located south of 95 Avenue NW and east of
		152 Street NW; SHERWOOD
11.	LDA24-0204	Tentative plan of subdivision to create separate titles for a semi-detached dwelling
	509326902-001	on Lot 32, Block 8, Plan 4014 HW, located south of 88 Avenue NW and west of 76
		Street NW; IDYLWYLDE
12.	LDA24-0206	Tentative plan of subdivision to create separate titles for a semi-detached dwelling
	513364031-001	on Lot J, Block 17A, Plan 8370 ET, located south of 81 Avenue NW and west of
		89 Street NW; KING EDWARD PARK
13.	LDA24-0208	Tentative plan of subdivision to create separate titles for a semi-detached dwelling
	513345146-001	on Lot 20, Block 18, Plan RN64, located north of 120 Avenue NW and east of 127
		Street NW; PRINCE CHARLES
5.	OTHER BUSINESS	



6th Floor, Edmonton Tower 10111 – 104 Avenue NW Edmonton, Alberta T5J 0J4

June 20, 2024

File No. LDA24-0109

Invistec Consulting Ltd. 1700, 10130 - 103 Street NW Edmonton, AB T5J 3N9

#### ATTENTION: Stephen Yu

RE: Tentative plan of subdivision to create 62 residential lots, one (1) Municipal Reserve lot, one (1) Environmental Reserve lot, and one (1) Public Utility Lot from Lot 1, Block 1, Plan 162 2688, located east of Meridian Street and south of 161 Avenue NE; QUARRY RIDGE

#### 1 The Subdivision by Plan is APPROVED on June 20, 2024, subject to the following conditions:

- that the owner dedicate Environmental Reserve (ER) as a 1.551 ha lot pursuant to Section 664(1.1)(b) of the Municipal Government Act as shown on the "Conditions of Approval" map, Enclosure I;
- that the owner dedicate Municipal Reserve (MR) as a 0.405 ha lot pursuant to Section 666 of the Municipal Government Act as shown on the "Conditions of Approval" map, Enclosure I;
- that the owner enter into a Servicing Agreement with the City of Edmonton pursuant to Section 655 of the Municipal Government Act;
- 4. that the owner prepare the necessary plans and documentation to grant new or carry forward existing easements and restrictive covenants in favour of the City of Edmonton, EPCOR Distribution & Transmission Inc., EPCOR Water Services Inc., and EPCOR Drainage Services, as required by the aforementioned agencies or shown on the engineering drawings that are deemed to be part of the Servicing Agreement;
- that the owner register an Access Easement for legal roadway access to the future remnant parcel within Lot 1, Block 1 Plan 162 2688 north of the future ER, as shown on the "Conditions of Approval" map, Enclosure I. The City shall be a party to the easement;
- that the owner register an easement in favour of EPCOR Drainage to facilitate connection of the public storm sewer system to the downstream private infrastructure on the Quarry Golf Course lands;
- that the approved subdivisions LDA24-0103 be registered prior to or concurrent with this application to facilitate logical roadway and utility connections;
- that Charter Bylaw 20846 to amend the Edmonton Zoning Bylaw shall be approved prior to the endorsement of the plan of survey;

- 9. that the owner dedicate additional Environmental Reserve to accommodate the 3 m Top of Bank pathway, if deemed necessary through the engineering drawing review and approval process, as shown on the "Conditions of Approval" map, Enclosure I;
- 10. that the owner register a Freeboard restrictive covenant in favour of EPCOR Drainage Services, against the lots backing onto the Storm Water Management Facility (SWMF), as shown on the "Conditions of Approval" map, Enclosure I;
- 11. that the owner register a Top of Bank restrictive covenant in favour of the City of Edmonton against the lots backing onto the Top of Bank, as per the applicable development restrictions shown by the Hoggan Engineering & Testing geotechnical report (File No. 6909-2), as shown on the "Conditions of Approval" map, Enclosure I;
- 12. that the owner register a Disturbed Soil restrictive covenant in favour of EPCOR Water Services Inc. and EPCOR Drainage Services, against the lots flanking the walkway(s)/Street, as shown on the "Conditions of Approval" map, Enclosure I; and
- 13. that the owner pay all outstanding property taxes prior to the endorsement of the plan of survey.

# II The Servicing Agreement required in Clause I (3) shall contain, among other things, the following conditions:

- 1. that the owner pay all servicing costs, assessments, roadway modification costs (including but not limited to sidewalk, shared use path and/or transit infrastructure), construction costs and inspection costs required by this subdivision;
- 2. that the owner pay all costs specified in the Servicing Agreement prior to endorsement of the plan of survey;
- 3. that the owner pay the Drainage Assessments applicable to this subdivision;
- 4. that the owner pay the Arterial Roadway Assessments applicable to this subdivision;
- 5. that the owner pay the Fire hall Offsite Levy applicable to this subdivision;
- 6. that the owner submits an Erosion and Sediment Control (ESC) Plan specific for this development and for implementation during and after construction in accordance with the City of Edmonton ESC Guidelines and Field Manual;
- 7. that the owner submits detailed engineering drawings and technical studies in accordance with the City of Edmonton Design and Construction Standards and to the satisfaction of the City Departments and affected utility agencies;
- that the owner construct all roadways to an approved Complete Streets design and cross-section. The Complete Streets design and cross-section details for the roadways will be determined through the engineering drawing review and approval process, and as a result, may require adjustments to the road right-of-way;

- 9. that the owner construct the first two east lanes of Meridian Street NW to an arterial roadway standard, from 161 Avenue NW to 167 Avenue NW, intersections including the 167 Avenue NW and Meridian Street NW intersection, channelization, accesses, 3 m shared use path on the east side, lighting, landscaping and any transitional improvements, as shown on the "Conditions of Approval" map, Enclosure II;
- 10. that the owner construct a temporary 12 m radius gravel surface turnaround with bollards or mini-barriers, to the satisfaction of Subdivision and Development Coordination, as shown on the "Conditions of Approval" map, Enclosure I;
- 11. that the owner pay for the installation of traffic signals that may include additional infrastructure modifications to support the installation at the intersection of Meridian Street NW and 167 Avenue NW, as shown on the "Conditions of Approval" map, Enclosure II;
- 12. that the owner construct a 3 m hard-surface shared use path, within the walkways, including "Shared Use" signage, lighting, bollards and landscaping, as shown on the "Conditions of Approval" map, Enclosure I;
- 13. that the owner construct a 3 m hard-surface shared use path including lighting and bollards, within the Storm Water Management Facility (SWMF) and the Municipal Reserve, as shown on the "Conditions of Approval" map, Enclosure I;
- 14. that the owner constructs a 3 m hard surface shared use path with "Shared Use" signage, and bollards, along the south ravine top of bank and east subdivision boundary top of bank, to the satisfaction of Subdivision and Development Coordination, as shown on the "Conditions of Approval" map, Enclosure I;
- 15. that the owner is responsible to provide naturalized landscaping within the environmental reserve (ER) lot to the satisfaction of Subdivision and Development Coordination. Ecological considerations will be reviewed through the submission of Engineering Drawing to the satisfaction of Urban Growth and Open Space Strategy (contact ecologyecircs@edmonton.ca for more information);
- 16. that the owner construct a temporary pedestrian connection between the SWMF and the south terminus of the top-of-bank trail, as shown on the Conditions of Approval map, Enclosure I;
- 17. that the owner constructs offsite sanitary and storm sewers to service the proposed subdivision, to the satisfaction of Subdivision and Development Coordination;
- 18. that the owner construct all fences wholly on privately-owned land and within the Municipal Reserve lot, to the satisfaction of Subdivision and Development Coordination, as shown on the "Conditions of Approval" map, Enclosure I; and
- 19. that the owner is responsible for the landscape design and construction within the Public Utility lot, the Reserve lots, road rights of way, and walkways to the satisfaction of City Departments and affected utility agencies.

Enclosures I and II are maps of the subdivision identifying major conditions of this approval.

Municipal Reserve (MR) for Lot 1, Block 1, Plan 1622688 was previously addressed with LDA15-0294 by registering a Deferred Reserve Caveat (DRC 162 193 060) on title. The DRC will be reduced with this subdivision to account for Municipal Reserve and Environmental Reserve dedication. The DRC will carry forward on the remainder of the title.

Please be advised that the approval is valid for one (1) year from the date on which the subdivision approval is given to the application. An extension beyond that time may be granted by the City of Edmonton.

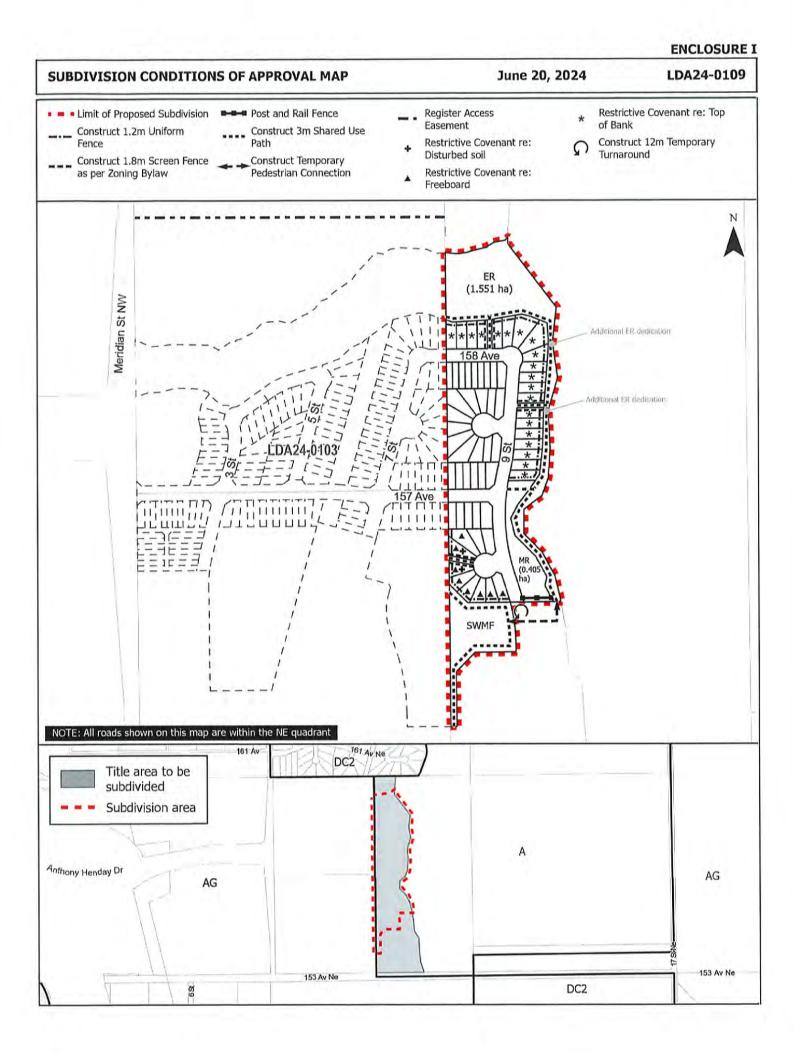
Please be advised that an appeal may be lodged in accordance with Section 678 of the Municipal Government Act with the Provincial Land and Property Rights Tribunal, 2nd Floor, 1229 - 91 Street SW, Edmonton, Alberta, T6X 1E9, within 14 days from the date of the receipt of this decision. The date of receipt of the decision is deemed to be seven (7) days from the date the decision is mailed.

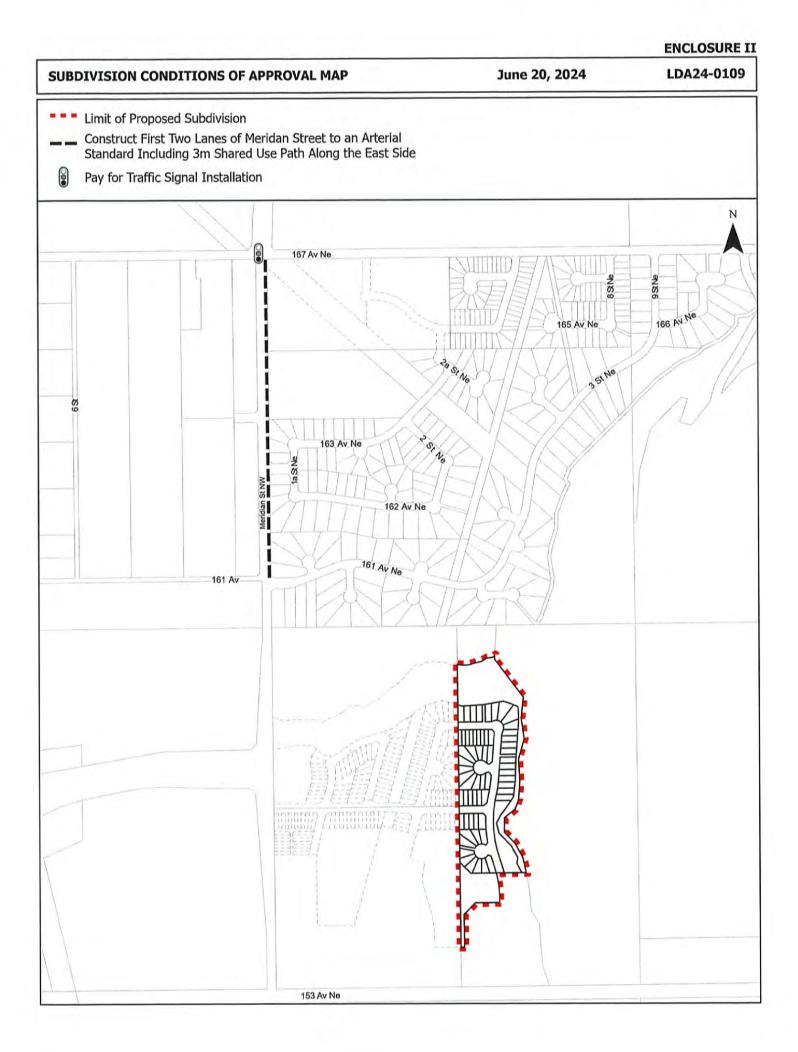
If you have further questions, please contact subdivisions@edmonton.ca.

Regards,

Blair McDowell Subdivision Authority

BM/tv/Posse #434650293-001







6th Floor, Edmonton Tower 10111 – 104 Avenue NW Edmonton, Alberta T5J 0J4

June 20, 2024

File No. LDA24-0128

Stantec Consulting Ltd. 400 - 10220 103 Avenue NW Edmonton, AB T5J 0K4

#### ATTENTION: Rod Heinricks

- RE: Tentative plan of subdivision to create 111 residential lots from Lot 2, Block 1, Plan 182 2720 located south of Edgemont Boulevard and east of Winterburn Road NW; **EDGEMONT**
- **I** The Subdivision by Plan is APPROVED on June 20, 2024, subject to the following conditions:
  - 1. that the owner enter into a Servicing Agreement with the City of Edmonton pursuant to Section 655 of the Municipal Government Act;
  - 2. that the owner prepare the necessary plans and documentation to grant new or carry forward existing easements and restrictive covenants in favour of the City of Edmonton, EPCOR Distribution & Transmission Inc., EPCOR Water Services Inc., and EPCOR Drainage Services, as required by the aforementioned agencies or shown on the engineering drawings that are deemed to be part of the Servicing Agreement;
  - that the owner modify the property lines to slightly realign the walkway to the satisfaction of Subdivision and Development Coordination, as shown on the "Conditions of Approval" map, Enclosure I;
  - 4. that the owner dedicate road right-of-way for portions of Edgemont Drive NW and Eaton Wynd that were constructed to support development of LA18-0552 to the east, as shown on the "Conditions of Approval" map, Enclosure II;
  - 5. that the owner be permitted to register this plan of subdivision in phases in sequential order, as shown on the "Conditions of Approval" map, Enclosure I;
  - 6. that the approved subdivision LDA19-0444 be registered prior to or concurrent with this application, to provide the logical roadway extension;
  - that the owner register a Disturbed Soil restrictive covenant in favour of EPCOR Water Services Inc against the lots flanking the walkway, as shown on the "Conditions of Approval" map, Enclosure I;
  - 8. that the owner register a Berm and Fence restrictive covenant and easement in favour of the City of Edmonton against the lots backing onto 215 Street, as shown on the "Conditions of Approval" map, Enclosure I; and

- 9. that the owner pay all outstanding property taxes prior to the endorsement of the plan of survey.
- II The Servicing Agreement required in Clause I (1) shall contain, among other things, the following conditions:
  - 1. that the owner pay all servicing costs, assessments, roadway modification costs (including but not limited to sidewalk, shared use path and/or transit infrastructure), construction costs and inspection costs required by this subdivision;
  - 2. that the owner pay all costs specified in the Servicing Agreement prior to endorsement of the plan of survey;
  - 3. that the owner pay the Drainage Assessments applicable to this subdivision;
  - 4. that the owner pay the Arterial Roadway Assessments applicable to this subdivision;
  - 5. that the owner pay the Fire hall Offsite Levy applicable to this subdivision;
  - 6. that the owner submits an Erosion and Sediment Control (ESC) Plan specific for this development and for implementation during and after construction in accordance with the City of Edmonton ESC Guidelines and Field Manual;
  - that the owner submits detailed engineering drawings and technical studies in accordance with the City of Edmonton Design and Construction Standards and to the satisfaction of the City Departments and affected utility agencies;
  - that the owner construct all roadways and alleys to an approved Complete Streets design and cross-section. The Complete Streets design and cross-section details for the roadways will be determined through the engineering drawing review and approval process, and as a result, may require adjustments to the road right-of-way;
  - that the owner construct a temporary emergency access, to an approved cross-section based on Section 3.6.11 of Complete Streets Design and Construction Standards, as conceptually shown on the "Conditions of Approval" map, Enclosure I;
  - 10. that the owner construct a 1.8 m concrete sidewalk with lighting and bollards within the walkway, to the satisfaction of Subdivision and Development Coordination, as shown on the "Conditions of Approval" map, Enclosure I;
  - 11. that the owner construct a 1 m berm centred on the property line, in accordance with the Complete Streets Design and Construction Standards (Drawing No. 2000), and a 1.8 m noise attenuation fence wholly within private property lines, in accordance with the Complete Streets Design and Construction Standards (Drawing No. 5205) for all lots backing onto 215 Street NW to the satisfaction of Subdivision and Development Coordination, as shown on the "Conditions of Approval" map, Enclosure I;
  - 12. that at the walkway opening, the noise attenuation fence must wrap to the limit of the rear setback of the lots adjacent to the walkway;

- that the owner construct all fences wholly on privately-owned land, to the satisfaction of Subdivision and Development Coordination, as shown on the "Conditions of Approval" map, Enclosure I; and
- 14. that the owner is responsible for the landscape design and construction within road rights of way, and the walkway to the satisfaction of City Departments and affected utility agencies.

Enclosure I is a map of the subdivision identifying major conditions of this approval.

Municipal Reserve (MR) for Lot 2, Block 1, Plan 1822720 were previously addressed with LDA18-0555 by registering a 0.379 ha Deferred Reserve Caveat (DRC). The DRC will carry forward on title.

Please be advised that the approval is valid for one (1) year from the date on which the subdivision approval is given to the application. An extension beyond that time may be granted by the City of Edmonton.

Please be advised that an appeal may be lodged in accordance to Section 678 of the Municipal Government Act with the Subdivision and Development Appeal Board, 10019 - 103 Avenue NW, Edmonton Alberta, T5J 0G9, within 14 days from the date of the receipt of this decision. The date of receipt of the decision is deemed to be seven (7) days from the date the decision is mailed.

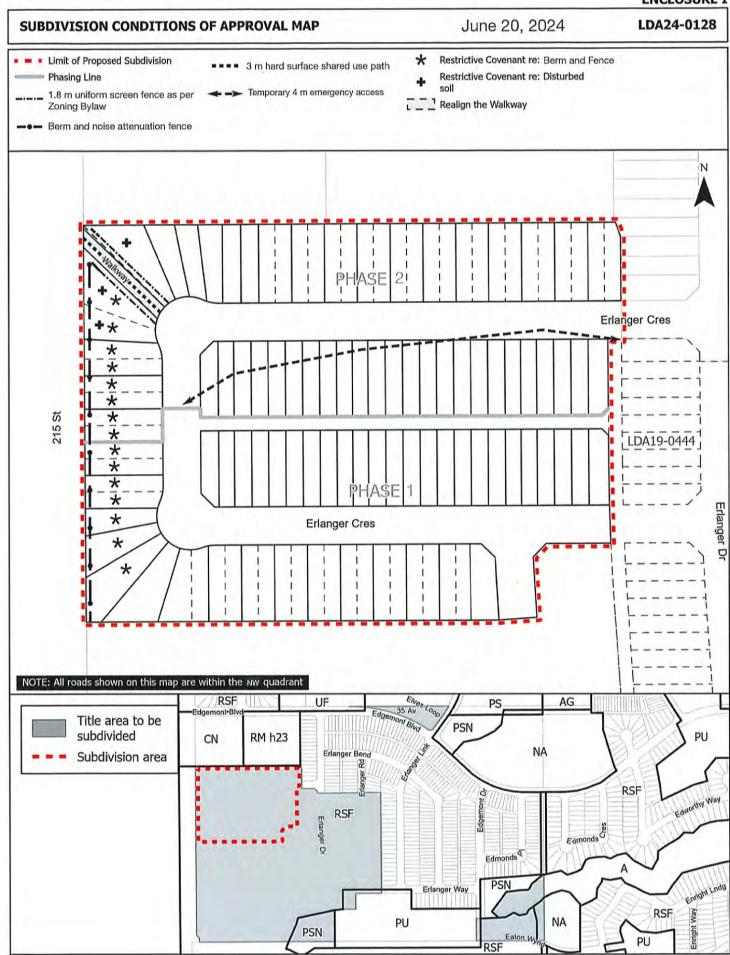
If you have further questions, please contact subdivisions@edmonton.ca.

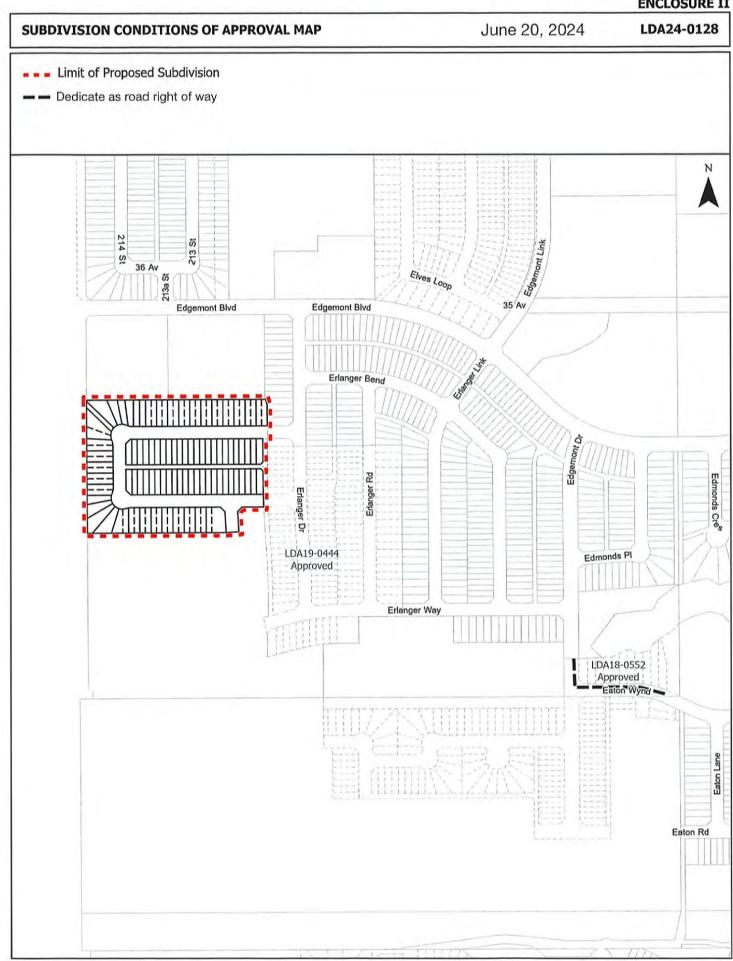
Regards,

Blair McDowell Subdivision Authority

BM/mc/Posse #502325777-001

**ENCLOSURE I** 





**ENCLOSURE II** 



6th Floor, Edmonton Tower 10111 – 104 Avenue NW Edmonton, Alberta T5J 0J4

June 20, 2024

File No. LDA24-0164

Davis Consulting Group 197 Wisteria Lane Fort Saskatchewan, AB T8L 0H1

#### ATTENTION: Chris Davis

RE: Tentative plan of subdivision to create 47 residential lots, and one (1) Municipal Reserve lot from Lot 200, Block A, Plan 2322155, located south of Maskekosihk Trail and west of 215 Street NW; STILLWATER

#### 1 The Subdivision by Plan is APPROVED on June 20, 2024, subject to the following conditions:

- that the owner dedicate Municipal Reserve (MR) as a 3.739 ha lot pursuant to Section 666 of the Municipal Government Act as shown on the "Conditions of Approval" map, Enclosure I;
- 2. that the owner enter into a Servicing Agreement with the City of Edmonton pursuant to Section 655 of the Municipal Government Act;
- 3. that the owner prepare the necessary plans and documentation to grant new or carry forward existing easements and restrictive covenants in favour of the City of Edmonton, EPCOR Distribution & Transmission Inc., EPCOR Water Services Inc., and EPCOR Drainage Services, as required by the aforementioned agencies or shown on the engineering drawings that are deemed to be part of the Servicing Agreement;
- that the approved subdivisions LDA22-0555 be registered prior to or concurrent with this application;
- that the owner register a Disturbed Soil restrictive covenant in favour of EPCOR Water Services Inc., against the lots flanking the walkway, as shown on the "Conditions of Approval" map, Enclosure I;
- that the owner register Temporary Public Access Easements for the 6 m temporary roadway connection to Stillwater Boulevard and the 3 m shared use path within the future SWMF PUL; and
- that the owner pay all outstanding property taxes prior to the endorsement of the plan of survey.

# II The Servicing Agreement required in Clause I (2) shall contain, among other things, the following conditions:

- 1. that the owner pay all servicing costs, assessments, roadway modification costs (including but not limited to sidewalk, shared use path and/or transit infrastructure), construction costs and inspection costs required by this subdivision;
- 2. that the owner pay all costs specified in the Servicing Agreement prior to endorsement of the plan of survey;
- 3. that the owner pay the Drainage Assessments applicable to this subdivision;
- 4. that the owner pay the Arterial Roadway Assessments applicable to this subdivision;
- 5. that the owner pay the Fire hall Offsite Levy applicable to this subdivision;
- 6. that the owner submits an Erosion and Sediment Control (ESC) Plan specific for this development and for implementation during and after construction in accordance with the City of Edmonton ESC Guidelines and Field Manual;
- 7. that the owner submits detailed engineering drawings and technical studies in accordance with the City of Edmonton Design and Construction Standards and to the satisfaction of the City Departments and affected utility agencies;
- 8. that the owner construct all roadways and alleys to an approved Complete Streets design and cross-section. The Complete Streets design and cross-section details for the roadways will be determined through the engineering drawing review and approval process, and as a result, may require adjustments to the road right-of-way;
- 9. that the owner construct the collector roadway (210 Street NW) to an approved Complete Streets design and cross-section, including a 3 m shared use path, as shown on the "Conditions of Approval" map, Enclosures I;
- 10. that the owner provides cash in lieu for the construction of the north-south 3m shared use path including lighting and bollards within the Municipal Reserve lot, and a zebra-marked crosswalk with pedestrian signage at the shared use path crossing on 19 Avenue NW, in accordance with the Stillwater School Fit Study, as shown on the "Conditions of Approval" map, Enclosure I;
- 11. that the owner construct a temporary 6 m gravel surface roadway connection, to the satisfaction of Subdivision and Development Coordination, as shown on the "Conditions of Approval" map, Enclosure I;
- 12. that the owner remove the existing temporary barricades and signage on Sunwapta Way NW, to allow Fire Rescue Services (FRS) vehicles access to the temporary emergency access, as shown on the "Conditions of Approval" map, Enclosure I;
- 13. that the owner construct appropriate traffic calming measures at the shared use path crossing on the 210 Street NW collector roadway, to the satisfaction of Subdivision and Development Coordination in collaboration with Safe Mobility, as shown on Enclosure I;

- 14. that the owner construct a 3 m hard surface shared use path with lighting, within the Storm Water Management Facility (SWMF) adjacent to the collector roadway, as per City of Edmonton Design and Construction Standards, to the satisfaction of Subdivision and Development Coordination, as shown on the "Conditions of Approval" map, Enclosure I;
- 15. that the owner construct a 3 m shared use path with bollards and lighting within the walkway; with a connection(s) to the adjacent shared use path, as shown on the "Conditions of Approval" map, Enclosure I;
- 16. that the engineering drawings include a wildlife crossing on 210 Street NW in accordance with the City of Edmonton's Wildlife Passage Engineering Design Guidelines, to the satisfaction of Subdivision and Development Coordination, as shown on "Conditions of Approval" map, Enclosure I;
- 17. that the owner construct all fences wholly on privately-owned land and the Municipal Reserve (MR) lot, to the satisfaction of Subdivision and Development Coordination, as shown on the "Conditions of Approval" map, Enclosure I; and
- 18. that the owner is responsible for the landscape design and construction within the Reserve lot, road right of way, and walkway, to the satisfaction of City Departments and affected utility agencies.

Enclosure I is a map of the subdivision identifying major conditions of this approval.

Municipal Reserve for Lot 200, Block A, Plan 232 2155 was addressed by a DRC with LDA22-0555. The DRC will be reduced for the dedication of the west portion of the school site with this subdivision and the future arterial roadway dedication through LDA22-0555 (Stage 6B). The DRC will carry forward on the title.

Please be advised that the approval is valid for one (1) year from the date on which the subdivision approval is given to the application. An extension beyond that time may be granted by the City of Edmonton.

Please be advised that an appeal may be lodged in accordance to Section 678 of the Municipal Government Act with the Subdivision and Development Appeal Board, 10019 - 103 Avenue NW, Edmonton Alberta, T5J 0G9, within 14 days from the date of the receipt of this decision. The date of receipt of the decision is deemed to be seven (7) days from the date the decision is mailed.

If you have further questions, please contact subdivisions@edmonton.ca.

Regards,

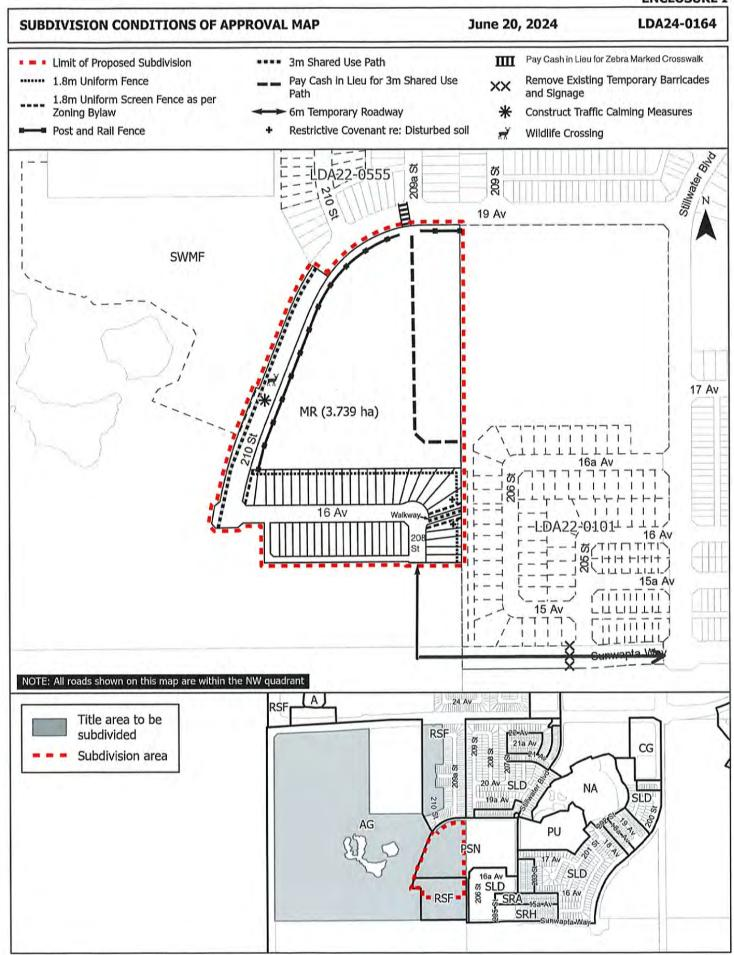
Blair McDowell Subdivision Authority

BM/mc/Posse #489854081-001

Enclosure

File No. LDA24-0164

**ENCLOSURE I** 





6th Floor, Edmonton Tower 10111 – 104 Avenue NW Edmonton, Alberta T5J 0J4

File No. LDA24-0147

Arc Surveys Ltd. 337 40 Avenue NE Calgary, AB T2E 2N4

June 20, 2024

#### ATTENTION: Chen Zheng

RE: Tentative plan of subdivision to create one (1) additional residential lot from Lot 21A, Block 4, Plan 012 4010, located north of 69 Avenue NW and east of 95 Street NW; HAZELDEAN

The Subdivision by Plan is APPROVED on June 20, 2024, subject to the following conditions:

- that the owner enter into a Servicing Agreement with the City of Edmonton for the payment of the applicable drainage assessments, pursuant to Section 655 of the Municipal Government Act (contact development.coordination@edmonton.ca);
- 2. that the final plan of survey shall conform to the attached revised tentative plan; and
- that the owner pay all outstanding property taxes prior to the endorsement of the plan of survey.

Enclosure I is an attachment of the major advisements throughout the subdivision process. Enclosure II is a map of the subdivision and identifies major conditions and advisements of this approval.

Please be advised that the approval is valid for one (1) year from the date on which the subdivision approval is given to the application. An extension beyond that time may be granted by the City of Edmonton.

Please be advised that the Subdivision Authority will not endorse the plan of subdivision or other instrument until the appeal period as prescribed by the Municipal Government Act has lapsed. An appeal may be lodged in accordance to Section 678 of the Municipal Government Act with the Subdivision and Development Appeal Board, 10019 - 103 Avenue NW, Edmonton Alberta, T5J 0G9, within 14 days from the date of the receipt of this decision. The date of receipt of the decision is deemed to be seven (7) days from the date the decision is mailed.

The Subdivision Authority did not receive comments from adjacent landowners. The application complies with the regulations set out in the Edmonton Zoning Bylaw, the land is serviceable, and the proposal advances a more compact urban form. The Subdivision Authority is of the opinion, after considering factors set out in Section 9 of the Matters Related to Subdivision and Development Regulation, that the land is suitable for the purpose for which the subdivision is intended.

If you have further questions, please contact subdivisions@edmonton.ca.

Regards,

Blair McDowell Subdivision Authority

BM/mc/Posse #505351541-001

Please be advised of the following:

#### Next Steps for Subdivision Approval

• The next step in the subdivision process is to have a legal instrument prepared (ie. Plan of Survey) in order to register the approved subdivision. The legal instrument is then forwarded to the City for endorsement along with the endorsement fee (\$715.00 - 2024 Fees Schedule) and subsequently released to the applicant for registration at the Land Titles Office.

#### **Transportation**

- There are existing boulevard trees adjacent to the site that must be protected during construction. For information about tree protection please refer to the City of Edmonton's website (search "Trees and Construction").
- Any and all costs associated with tree work requests (removal, pruning or other) and/or remediation from damages are borne on to the proponent as per the Corporate Tree Management Policy (C456C). All work is to be carried out by Urban Forestry who can be contacted at citytrees@edmonton.ca. Removal of City of Edmonton trees must follow the Live Tree Removal Guidelines which include community notice and value compensation.
- Access for future development must be to the adjacent alley as per the General Regulations (Section 6.1) in the 2.10 RS Small Scale Residential Zone of Zoning Bylaw 20001.
- The existing sign that encroaches into the 69 Avenue NW road right of way must be removed, or the owner must enter into an Encroachment Agreement with the City of Edmonton. Please contact encroachmentagreements@ edmonton.ca for information (adequate sightlines must be maintained at the corner of 95 Street and 69 Avenue. It ensures clear sightlines distances as per the City's Complete Streets Design and Construction Standards and facilitates the safe movement of all road users).

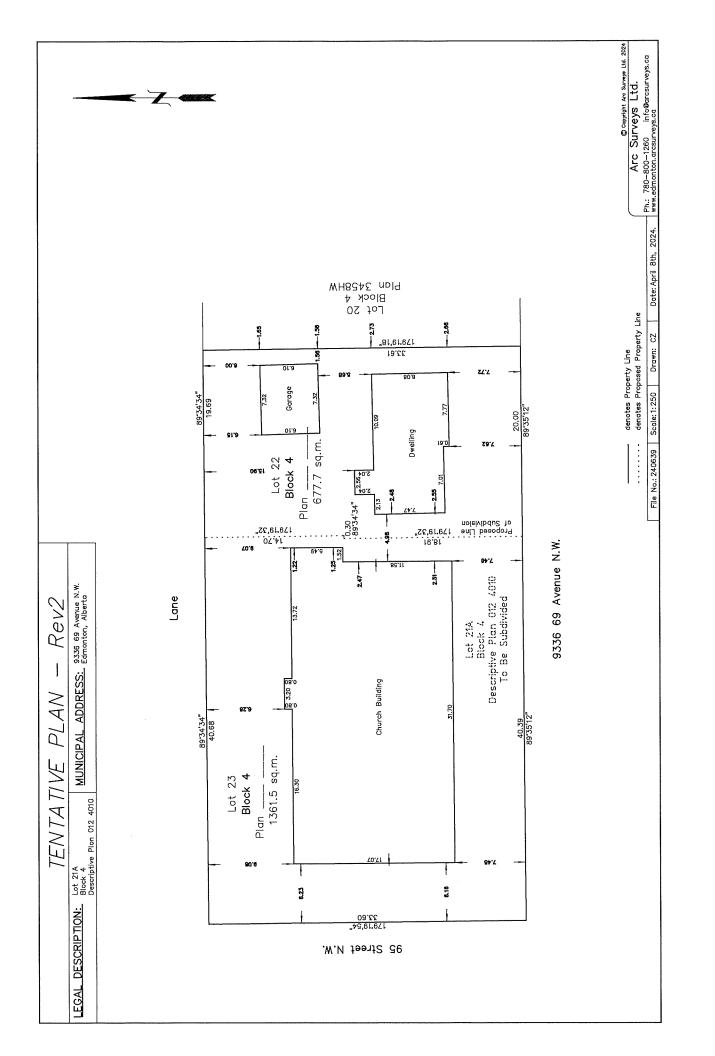
#### **Building / Site**

• The owner shall ensure that any change in property boundaries does not cause any structures on site to become non-compliant with the Safety Codes Act and the Alberta Building Code. Permits may be required for such changes. Please contact 311 for more information.

#### **Servicing**

- The owner is required to make satisfactory arrangements for, and pay all costs associated with separate servicing to each lot, as well as the modification, relocation and/or removal of existing services. For further information, please contact: EPCOR Distribution & Transmission Inc. (780-412-4000), TELUS Communications (Edmonton) Inc. (Real Estate Division [Rights of Way] 780-508-2456), ATCO Gas (780-424-5222), and EPCOR Drainage Services (Water and Sewer Servicing 780-496-5444).
- The existing services (water and sanitary) enter the proposed subdivision approximately 47.5 m east of the east property line of the 95 Street NW lot line off the lane and 30.4 m east of the east property line of the 95 Street NW lot line off the lane. The existing storm service exists on 95 Street NW at 0.3m south of the north property line of existing Lot 21A. As per the EPCOR Drainage Services Bylaw and the EPCOR Water Services and Wastewater Treatment Bylaw, these services cannot cross the proposed property line.

• If power service crosses the proposed property line the owner may be required to provide a blanket easement in favour of EPCOR Distribution & Transmission Inc. If required, said easement shall be registered prior to or concurrent with the final plan of survey (contact EPCOR Land Administration Group at 780-412-3252).





6th Floor, Edmonton Tower 10111 – 104 Avenue NW Edmonton, Alberta T5J 0J4

June 20, 2024

File No. LDA24-0169

Satt Engineering Ltd. 206 - 3132 Parsons Road NW Edmonton, AB T6N 1L6

#### ATTENTION: Floyd Strochinski

RE: Tentative plan of subdivision to create one (1) additional residential lot from Lot 425, Block 8, Plan 7540 AH, located north of 108 Avenue NW and west of 108 Street NW; CENTRAL MCDOUGALL

#### The Subdivision by Plan is APPROVED on June 20, 2024, subject to the following conditions:

- that the owner apply for a permit to demolish the existing dwelling prior to endorsement of the final plan. Demolition permits can be obtained from Development Services. Apply online at www.edmonton.ca/permits; and
- that the owner pay all outstanding property taxes prior to the endorsement of the plan of survey.

Enclosure I is an attachment of the major advisements throughout the subdivision process. Enclosure II is a map of the subdivision and identifies major conditions and advisements of this approval.

Please be advised that the approval is valid for one (1) year from the date on which the subdivision approval is given to the application. An extension beyond that time may be granted by the City of Edmonton.

Please be advised that the Subdivision Authority will not endorse the plan of subdivision or other instrument until the appeal period as prescribed by the Municipal Government Act has lapsed. An appeal may be lodged in accordance to Section 678 of the Municipal Government Act with the Subdivision and Development Appeal Board, 10019 - 103 Avenue NW, Edmonton Alberta, T5J 0G9, within 14 days from the date of the receipt of this decision. The date of receipt of the decision is deemed to be seven (7) days from the date the decision is mailed.

The Subdivision Authority did not receive comments from adjacent landowners. The application complies with the regulations set out in the Edmonton Zoning Bylaw, the land is serviceable, and the proposal advances a more compact urban form. The Subdivision Authority is of the opinion, after considering factors set out in Section 9 of the Matters Related to Subdivision and Development Regulation, that the land is suitable for the purpose for which the subdivision is intended.

If you have further questions, please contact subdivisions@edmonton.ca.

Regards,

Blair McDowell Subdivision Authority

BM/tn/Posse #508152392-001

Please be advised of the following:

#### Next Steps for Subdivision Approval

• The next step in the subdivision process is to have a legal instrument prepared (ie. Plan of Survey) in order to register the approved subdivision. The legal instrument is then forwarded to the City for endorsement along with the endorsement fee (\$715.00 - 2024 Fees Schedule) and subsequently released to the applicant for registration at the Land Titles Office.

#### **Transportation**

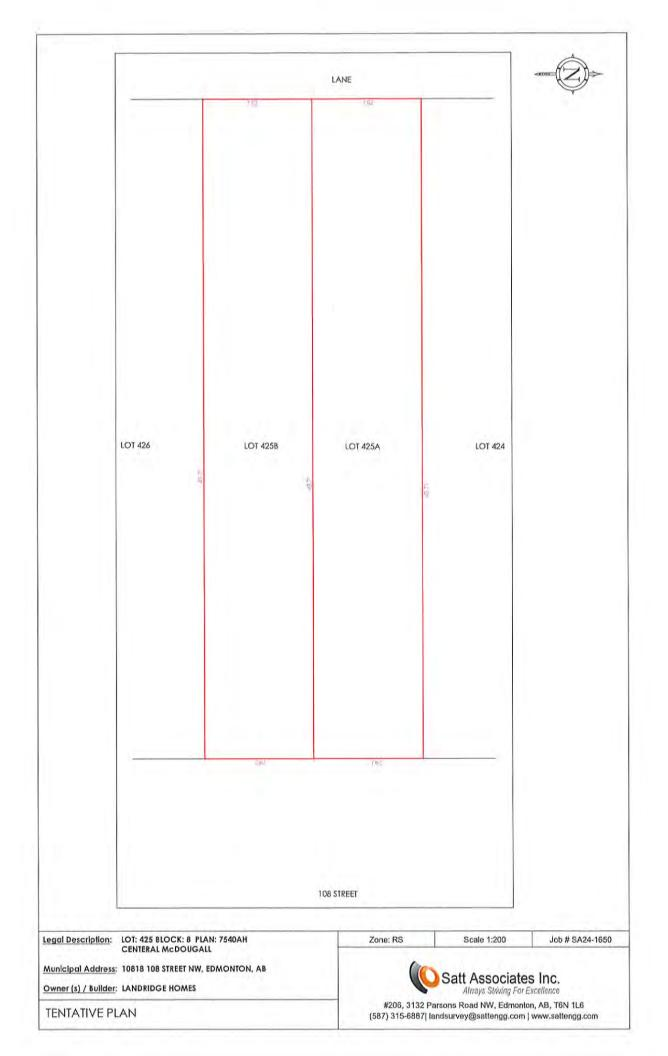
- There are existing boulevard trees adjacent to the site that must be protected during construction. For information about tree protection please refer to the City of Edmonton's website (search "Trees and Construction").
- Any and all costs associated with tree work requests (removal, pruning or other) and/or remediation from damages are borne on to the proponent as per the Corporate Tree Management Policy (C456C). All work is to be carried out by Urban Forestry who can be contacted at citytrees@edmonton.ca. Removal of City of Edmonton trees must follow the Live Tree Removal Guidelines which include community notice and value compensation.
- Access for future development must be to the adjacent alley as per the General Regulations (Section 6.1) in the 2.10 RS Small Scale Residential Zone of Zoning Bylaw 20001.
- There is an existing power pole in the alley. Site access must maintain a minimum clearance of 1.0 m from the closet edge of the power pole to the closest edge of the proposed driveway.

### Building / Site

• The owner shall ensure that any change in property boundaries does not cause any structures on site to become non-compliant with the Safety Codes Act and the Alberta Building Code. Permits may be required for such changes. Please contact 311 for more information.

#### <u>Servicing</u>

- The owner is required to make satisfactory arrangements for, and pay all costs associated with separate servicing to each lot, as well as the modification, relocation and/or removal of existing services. For further information, please contact: EPCOR Distribution & Transmission Inc. (780-412-4000), TELUS Communications (Edmonton) Inc. (Real Estate Division [Rights of Way] 780-508-2456), ATCO Gas (780-424-5222), and EPCOR Drainage Services (Water and Sewer Servicing 780-496-5444).
- The existing services (water and sanitary) enter the proposed subdivision off of the lane approximately 0.32 m south of the north property line of Lot 425. As per the EPCOR Drainage Services Bylaw and the EPCOR Water Services and Wastewater Treatment Bylaw, these services cannot cross the proposed property line.
- There is a deficiency in on-street hydrant spacing adjacent to the property. The applicant/owner is advised to review on-site fire protection requirements to ensure adequate coverage (contact EPCOR Water at 780-412-3955).





6th Floor, Edmonton Tower 10111 – 104 Avenue NW Edmonton, Alberta T5J 0J4

June 20, 2024

File No. LDA24-0171

Satt Engineering Ltd. 206 - 3132 Parsons Road NW Edmonton, AB T6N 1L6

ATTENTION: Floyd Strochinski

RE: Tentative plan of subdivision to create one (1) additional residential lot from Lot 31, Block 1, Plan 1275 HW, located south of 76 Avenue NW and west of 116 Street NW; BELGRAVIA

#### The Subdivision by Plan is APPROVED on June 20, 2024, subject to the following conditions:

- that the owner apply for a permit to demolish the existing dwelling and garage prior to endorsement of the final plan. Demolition permits can be obtained from Development Services. Apply online at www.edmonton.ca/permits; and
- that the owner pay all outstanding property taxes prior to the endorsement of the plan of survey.

Enclosure I is an attachment of the major advisements throughout the subdivision process. Enclosure II is a map of the subdivision and identifies major conditions and advisements of this approval.

Please be advised that the approval is valid for one (1) year from the date on which the subdivision approval is given to the application. An extension beyond that time may be granted by the City of Edmonton.

Please be advised that the Subdivision Authority will not endorse the plan of subdivision or other instrument until the appeal period as prescribed by the Municipal Government Act has lapsed. An appeal may be lodged in accordance to Section 678 of the Municipal Government Act with the Subdivision and Development Appeal Board, 10019 - 103 Avenue NW, Edmonton Alberta, T5J 0G9, within 14 days from the date of the receipt of this decision. The date of receipt of the decision is deemed to be seven (7) days from the date the decision is mailed.

The Subdivision Authority did not receive comments from adjacent landowners. The application complies with the regulations set out in the Edmonton Zoning Bylaw, the land is serviceable, and the proposal advances a more compact urban form. The Subdivision Authority is of the opinion, after considering factors set out in Section 9 of the Matters Related to Subdivision and Development Regulation, that the land is suitable for the purpose for which the subdivision is intended.

If you have further questions, please contact subdivisions@edmonton.ca.

Regards,

Blair McDowell Subdivision Authority

BM/tn/Posse #508160349-001

Please be advised of the following:

#### Next Steps for Subdivision Approval

• The next step in the subdivision process is to have a legal instrument prepared (ie. Plan of Survey) in order to register the approved subdivision. The legal instrument is then forwarded to the City for endorsement along with the endorsement fee (\$715.00 - 2024 Fees Schedule) and subsequently released to the applicant for registration at the Land Titles Office.

#### **Transportation**

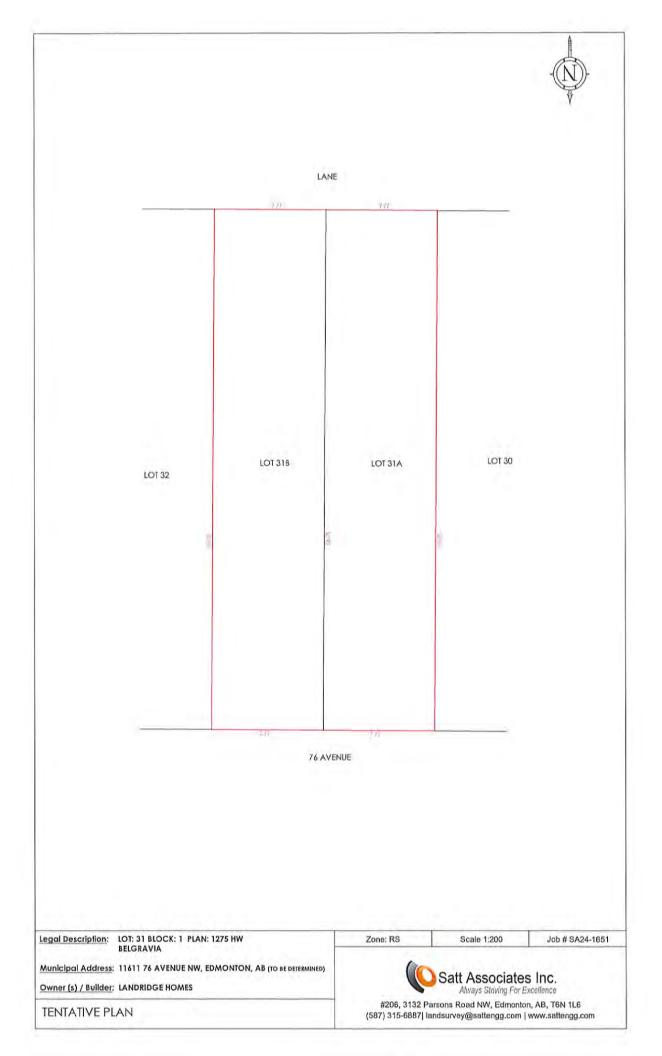
- There are existing boulevard trees adjacent to the site that must be protected during construction. For information about tree protection please refer to the City of Edmonton's website (search "Trees and Construction").
- Any and all costs associated with tree work requests (removal, pruning or other) and/or remediation from damages are borne on to the proponent as per the Corporate Tree Management Policy (C456C). All work is to be carried out by Urban Forestry who can be contacted at citytrees@edmonton.ca. Removal of City of Edmonton trees must follow the Live Tree Removal Guidelines which include community notice and value compensation.
- Access for future development must be to the adjacent alley as per the General Regulations (Section 6.1) in the 2.10 RS Small Scale Residential Zone of Zoning Bylaw 20001.
- There is an existing power pole in the alley. Site access must maintain a minimum clearance of 1.0 m from the closet edge of the power pole to the closest edge of the proposed driveway.

#### Building / Site

• The owner shall ensure that any change in property boundaries does not cause any structures on site to become non-compliant with the Safety Codes Act and the Alberta Building Code. Permits may be required for such changes. Please contact 311 for more information.

#### <u>Servicing</u>

- The owner is required to make satisfactory arrangements for, and pay all costs associated with separate servicing to each lot, as well as the modification, relocation and/or removal of existing services. For further information, please contact: EPCOR Distribution & Transmission Inc. (780-412-4000), TELUS Communications (Edmonton) Inc. (Real Estate Division [Rights of Way] 780-508-2456), ATCO Gas (780-424-5222), and EPCOR Drainage Services (Water and Sewer Servicing 780-496-5444).
- The existing services (water and sanitary) enter the proposed subdivision off of the lane approximately 6.3 m east of the west property line of Lot 31. As per the EPCOR Drainage Services Bylaw and the EPCOR Water Services and Wastewater Treatment Bylaw, these services cannot cross the proposed property line.





6th Floor, Edmonton Tower 10111 – 104 Avenue NW Edmonton, Alberta T5J 0J4

June 20, 2024

File No. LDA24-0187

Marker Geomatics Inc. 11721 170 Street NW Edmonton AB T5M 3W7

#### ATTENTION: Cody Moser

RE: Tentative plan of subdivision to create separate titles for a semi-detached dwelling on Lot 10, Block 54, Plan 4439 HW, located north of 109A Avenue NW and east of 122 Street NW; WESTMOUNT

#### The Subdivision by Plan is APPROVED on June 20, 2024, subject to the following conditions:

- that the owner make satisfactory arrangements with EPCOR Water Services Inc. and EPCOR Drainage Services for the provision of separate services (water and sewer) to the proposed north lot; and
- 2. that the owner pay all outstanding property taxes prior to the endorsement of the plan of survey.

Enclosure I is an attachment of the major advisements throughout the subdivision process. Enclosure II is a map of the subdivision and identifies major conditions and advisements of this approval.

Please be advised that the approval is valid for one (1) year from the date on which the subdivision approval is given to the application. An extension beyond that time may be granted by the City of Edmonton.

Please be advised that the Subdivision Authority will not endorse the plan of subdivision or other instrument until the appeal period as prescribed by the Municipal Government Act has lapsed. An appeal may be lodged in accordance to Section 678 of the Municipal Government Act with the Subdivision and Development Appeal Board, 10019 - 103 Avenue NW, Edmonton Alberta, T5J 0G9, within 14 days from the date of the receipt of this decision. The date of receipt of the decision is deemed to be seven (7) days from the date the decision is mailed.

The Subdivision Authority received comments from adjacent landowners and community members. The application complies with the regulations set out in the Edmonton Zoning Bylaw, the land is serviceable, and the proposal advances a more compact urban form. The Subdivision Authority is of the opinion, after considering factors set out in Section 9 of the Matters Related to Subdivision and Development Regulation and the comments from adjacent landowners, that the land is suitable for the purpose for which the subdivision is intended.

If you have further questions, please contact subdivisions@edmonton.ca.

Regards,

Blair McDowell Subdivision Authority

BM/tn/Posse #509592405-001

Please be advised of the following:

#### Next Steps for Subdivision Approval

• The next step in the subdivision process is to have a legal instrument prepared (ie. Plan of Survey) in order to register the approved subdivision. The legal instrument is then forwarded to the City for endorsement along with the endorsement fee (\$715.00 - 2024 Fees Schedule) and subsequently released to the applicant for registration at the Land Titles Office.

#### **Transportation**

- That the owner discharge the existing encroachment agreement (Instrument 962 061 828). A request to discharge the encroachment agreement must be submitted to the City of Edmonton Law Branch. The applicant can contact the Law Branch at legalserviceinquiries.ca
- There are existing boulevard trees adjacent to the site that must be protected during construction. For information about tree protection please refer to the City of Edmonton's website (search "Trees and Construction").
- Any and all costs associated with tree work requests (removal, pruning or other) and/or remediation from damages are borne on to the proponent as per the Corporate Tree Management Policy (C456C). All work is to be carried out by Urban Forestry who can be contacted at citytrees@edmonton.ca. Removal of City of Edmonton trees must follow the Live Tree Removal Guidelines which include community notice and value compensation.
- Access for future development must be to the adjacent alley as per the General Regulations (Section 6.1) in the 2.10 RS Small Scale Residential Zone of Zoning Bylaw 20001.

#### **Building / Site**

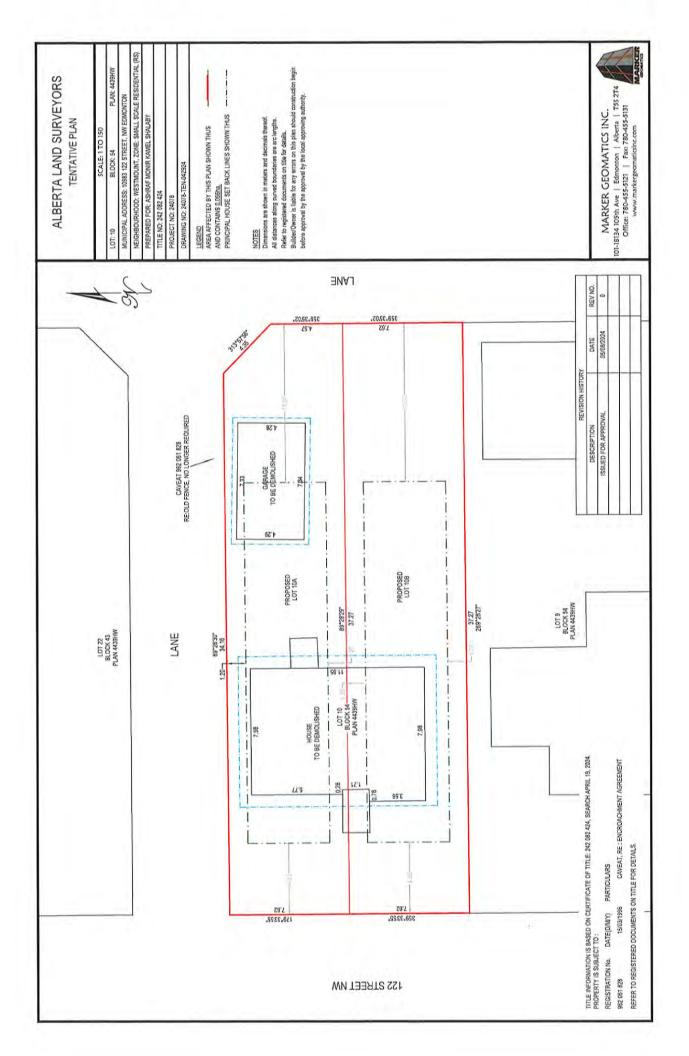
• The owner shall ensure that any change in property boundaries does not cause any structures on site to become non-compliant with the Safety Codes Act and the Alberta Building Code. Permits may be required for such changes. Please contact 311 for more information.

#### <u>Servicing</u>

- The owner is required to make satisfactory arrangements for, and pay all costs associated with separate servicing to each lot, as well as the modification, relocation and/or removal of existing services. For further information, please contact: EPCOR Distribution & Transmission Inc. (780-412-4000), TELUS Communications (Edmonton) Inc. (Real Estate Division [Rights of Way] 780-508-2456), ATCO Gas (780-424-5222), and EPCOR Drainage Services (Water and Sewer Servicing 780-496-5444).
- The existing services (water and sanitary) enter the proposed subdivision approximately 6.9 m north of the south property line of Lot 10 off the lane. As per the EPCOR Drainage Services Bylaw and the EPCOR Water Services and Wastewater Treatment Bylaw, these services cannot cross the proposed property line.
- There is an existing power pole and guy wire that may interfere with access to the proposed Lot 10A. Subdivision Planning recommends that the applicant/owner contact EPCOR Distribution & Transmission to confirm whether this pole will inhibit alley access to the site, which may result in a delay with the issuance of the Development Permit. Site access must maintain a minimum clearance of 1 m from the closest edge of the power pole to the closest edge of the proposed

driveway. Contact EPCOR Customer Engineering Services for more information (ces@epcor.com or 780-412-3128).

• Overhead power lines are located on or adjacent to the subject site. It is important to prevent structural conflicts with electrical equipment. At the Development Permit stage, power poles, transformers, and other electrical equipment near the subject site must be included on all site plans and drawings. If a structure is greater than 5.5 m in height and has a setback of 4.5 m or less from the property line, please advise EPCOR Power's Customer Engineering Services (CES@epcor.com or 780-412-3128). They will provide feedback from a safety perspective, to help ensure Alberta Electrical Utility Code clearance requirements are achieved. For more information, refer to EPCOR Power's website at www.epcor.com (search "Building Structures and Power Equipment Clearances").





6th Floor, Edmonton Tower 10111 – 104 Avenue NW Edmonton, Alberta T5J 0J4

June 20, 2024

File No. LDA24-0192

Satt Engineering Ltd. 206 - 3132 Parsons Road NW Edmonton, AB T6N 1L6

ATTENTION: Floyd Strochinski

RE: Tentative plan of subdivision to create separate titles for a semi-detached dwelling on Lot 30, Block 2, Plan 2947 HW, located north of 93 Avenue NW and east of 86 Street NW; **STRATHEARN** 

The Subdivision by Plan is APPROVED on June 20, 2024, subject to the following conditions:

- that the owner make satisfactory arrangements with EPCOR Water Services Inc. and EPCOR Drainage Services for the provision of separate services (water and sewer) to the proposed south lot;
- that the owner apply for a permit to demolish the existing dwelling and garage prior to endorsement of the final plan. Demolition permits can be obtained from Development Services. Apply online at www.edmonton.ca/permits;
- 3. that the final plan of survey shall conform to the attached revised tentative plan; and
- 4. that the owner pay all outstanding property taxes prior to the endorsement of the plan of survey.

Enclosure I is an attachment of the major advisements throughout the subdivision process. Enclosure II is a map of the subdivision and identifies major conditions and advisements of this approval.

Please be advised that the approval is valid for one (1) year from the date on which the subdivision approval is given to the application. An extension beyond that time may be granted by the City of Edmonton.

Please be advised that the Subdivision Authority will not endorse the plan of subdivision or other instrument until the appeal period as prescribed by the Municipal Government Act has lapsed. An appeal may be lodged in accordance to Section 678 of the Municipal Government Act with the Subdivision and Development Appeal Board, 10019 - 103 Avenue NW, Edmonton Alberta, T5J 0G9, within 14 days from the date of the receipt of this decision. The date of receipt of the decision is deemed to be seven (7) days from the date the decision is mailed.

The Subdivision Authority did not receive comments from adjacent landowners. The application complies with the regulations set out in the Edmonton Zoning Bylaw, the land is serviceable, and the proposal advances a more compact urban form. The Subdivision Authority is of the opinion, after considering factors set out in Section 9 of the Matters Related to Subdivision and Development Regulation, that the land is suitable for the purpose for which the subdivision is intended.

If you have further questions, please contact subdivisions@edmonton.ca.

Regards,

Blair McDowell Subdivision Authority

BM/tn/Posse #509324122-001

# Next Steps for Subdivision Approval

• The next step in the subdivision process is to have a legal instrument prepared (ie. Plan of Survey) in order to register the approved subdivision. The legal instrument is then forwarded to the City for endorsement along with the endorsement fee (\$715.00 - 2024 Fees Schedule) and subsequently released to the applicant for registration at the Land Titles Office.

# **Transportation**

- There are existing boulevard trees adjacent to the site that must be protected during construction. For information about tree protection please refer to the City of Edmonton's website (search "Trees and Construction").
- Any and all costs associated with tree work requests (removal, pruning or other) and/or remediation from damages are borne on to the proponent as per the Corporate Tree Management Policy (C456C). All work is to be carried out by Urban Forestry who can be contacted at citytrees@edmonton.ca. Removal of City of Edmonton trees must follow the Live Tree Removal Guidelines which include community notice and value compensation.
- Access for future development must be to the adjacent alley as per the General Regulations (Section 6.1) in the 2.10 RS Small Scale Residential Zone of Zoning Bylaw 20001.
- The Strathearn neighbourhood is on the Neighbourhood Alley Renewal Program. This specific site is scheduled for renewal sometime between 2024-2025. Alley Renewal involves reconstruction and repaving, fixing surface drainage where possible, and upgrading of existing alley lighting to LED fixtures. Utility assessments and repairs, along with removals and pruning of trees and shrubs, are also completed. Subdivision Planning recommends that the owner/applicant email BuildingGreatNeighbourhoods@edmonton.ca to coordinate any work on road right-of-way.
- There are existing concrete stairs that encroach onto the 86 Street road right-of-way that must be removed with future redevelopment of the site. Permanent objects are not permitted to encroach within road right-of-way without entering into an Encroachment Agreement with the City of Edmonton. Email encroachmentagreements@edmonton.ca for information on Encroachment Agreements.

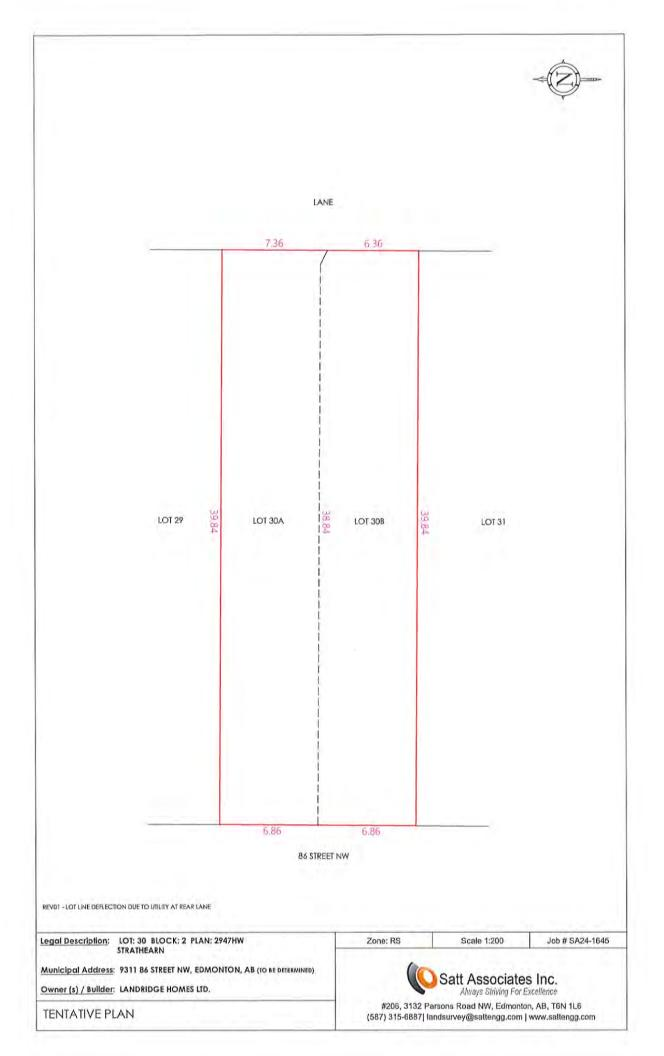
# Building / Site

• The owner shall ensure that any change in property boundaries does not cause any structures on site to become non-compliant with the Safety Codes Act and the Alberta Building Code. Permits may be required for such changes. Please contact 311 for more information.

# <u>Servicing</u>

The owner is required to make satisfactory arrangements for, and pay all costs associated with separate servicing to each lot, as well as the modification, relocation and/or removal of existing services. For further information, please contact: EPCOR Distribution & Transmission Inc. (780-412-4000), TELUS Communications (Edmonton) Inc. (Real Estate Division [Rights of Way] 780-508-2456), ATCO Gas (780-424-5222), and EPCOR Drainage Services (Water and Sewer Servicing 780-496-5444).

• The existing services (water and sanitary) enter the proposed subdivision approximately 6.72 m south of the north property line of Lot 30 off the lane. As per the EPCOR Drainage Services Bylaw and the EPCOR Water Services and Wastewater Treatment Bylaw, these services cannot cross the proposed property line.





6th Floor, Edmonton Tower 10111 – 104 Avenue NW Edmonton, Alberta T5J 0J4

June 20, 2024

File No. LDA24-0196

Satt Engineering Ltd. 206 - 3132 Parsons Road NW Edmonton, AB T6N 1L6

ATTENTION: Floyd Strochinski

RE: Tentative plan of subdivision to create separate titles for a semi-detached dwelling on Lot 26, Block 21, Plan 2609 HW, located north of 62 Avenue NW and west of 109a Street NW; PARKALLEN

The Subdivision by Plan is APPROVED on June 20, 2024, subject to the following conditions:

- that the owner make satisfactory arrangements with EPCOR Water Services Inc. and EPCOR Drainage Services for the provision of separate services (water and sewer) to the proposed east lot; and
- 2. that the owner pay all outstanding property taxes prior to the endorsement of the plan of survey.

Enclosure I is an attachment of the major advisements throughout the subdivision process. Enclosure II is a map of the subdivision and identifies major conditions and advisements of this approval.

Please be advised that the approval is valid for one (1) year from the date on which the subdivision approval is given to the application. An extension beyond that time may be granted by the City of Edmonton.

Please be advised that the Subdivision Authority will not endorse the plan of subdivision or other instrument until the appeal period as prescribed by the Municipal Government Act has lapsed. An appeal may be lodged in accordance to Section 678 of the Municipal Government Act with the Subdivision and Development Appeal Board, 10019 - 103 Avenue NW, Edmonton Alberta, T5J 0G9, within 14 days from the date of the receipt of this decision. The date of receipt of the decision is deemed to be seven (7) days from the date the decision is mailed.

The Subdivision Authority received comments from adjacent landowners and community members. The application complies with the regulations set out in the Edmonton Zoning Bylaw, the land is serviceable, and the proposal advances a more compact urban form. The Subdivision Authority is of the opinion, after considering factors set out in Section 9 of the Matters Related to Subdivision and Development Regulation and the comments from adjacent landowners, that the land is suitable for the purpose for which the subdivision is intended.

Regards,

Blair McDowell Subdivision Authority

BM/tn/Posse #507577916-001

# Next Steps for Subdivision Approval

• The next step in the subdivision process is to have a legal instrument prepared (ie. Plan of Survey) in order to register the approved subdivision. The legal instrument is then forwarded to the City for endorsement along with the endorsement fee (\$715.00 - 2024 Fees Schedule) and subsequently released to the applicant for registration at the Land Titles Office.

# **Transportation**

- There are existing boulevard trees adjacent to the site that must be protected during construction. For information about tree protection please refer to the City of Edmonton's website (search "Trees and Construction").
- Any and all costs associated with tree work requests (removal, pruning or other) and/or remediation from damages are borne on to the proponent as per the Corporate Tree Management Policy (C456C). All work is to be carried out by Urban Forestry who can be contacted at citytrees@edmonton.ca. Removal of City of Edmonton trees must follow the Live Tree Removal Guidelines which include community notice and value compensation.
- Access for future development must be to the adjacent alley as per the General Regulations (Section 6.1) in the 2.10 RS Small Scale Residential Zone of Zoning Bylaw 20001.

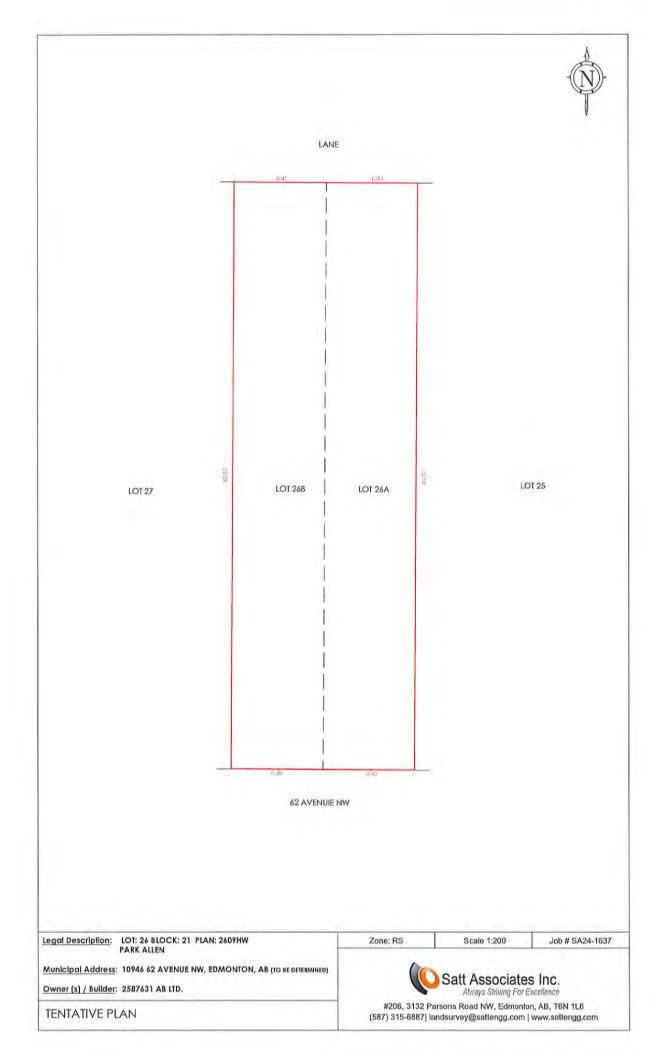
# **Building / Site**

• The owner shall ensure that any change in property boundaries does not cause any structures on site to become non-compliant with the Safety Codes Act and the Alberta Building Code. Permits may be required for such changes. Please contact 311 for more information.

# **Servicing**

- The owner is required to make satisfactory arrangements for, and pay all costs associated with separate servicing to each lot, as well as the modification, relocation and/or removal of existing services. For further information, please contact: EPCOR Distribution & Transmission Inc. (780-412-4000), TELUS Communications (Edmonton) Inc. (Real Estate Division [Rights of Way] 780-508-2456), ATCO Gas (780-424-5222), and EPCOR Drainage Services (Water and Sewer Servicing 780-496-5444).
- The existing services (water and sanitary) enter the proposed subdivision approximately 6.94 m west of the east property line of Lot 26 off 62 Avenue NW. As per the EPCOR Drainage Services Bylaw and the EPCOR Water Services and Wastewater Treatment Bylaw, these services cannot cross the proposed property line.
- There is a deficiency in on-street hydrant spacing adjacent to the property. The applicant/owner is advised to review on-site fire protection requirements to ensure adequate coverage (contact EPCOR Water at 780-412-3955).
- Overhead power lines are located on or adjacent to the subject site. It is important to prevent structural conflicts with electrical equipment. At the Development Permit stage, power poles, transformers, and other electrical equipment near the subject site must be included on all site plans and drawings. If a structure is greater than 5.5 m in height and has a setback of 4.5 m or less from the property line, please advise EPCOR Power's Customer Engineering Services

(CES@epcor.com or 780-412-3128). They will provide feedback from a safety perspective, to help ensure Alberta Electrical Utility Code clearance requirements are achieved. For more information, refer to EPCOR Power's website at www.epcor.com (search "Building Structures and Power Equipment Clearances").





6th Floor, Edmonton Tower 10111 – 104 Avenue NW Edmonton, Alberta T5J 0J4

File No. LDA24-0203

June 20, 2024

LN Land Development Technologies Inc. 100 - 18520 Stony Plain Road NW Edmonton, AB T5S 1A8

# ATTENTION: Geoff Scott

RE: Tentative plan of subdivision to create separate titles for a semi-detached dwelling from Lot 20, Block 48, Plan 4549 AQ, located south of 95 Avenue NW and east of 152 Street NW; **SHERWOOD** 

The Subdivision by Plan is APPROVED on June 20, 2024, subject to the following conditions:

 that the owner pay all outstanding property taxes prior to the endorsement of the plan of survey.

Enclosure I is an attachment of the major advisements throughout the subdivision process. Enclosure II is a map of the subdivision and identifies major conditions and advisements of this approval.

Please be advised that the approval is valid for one (1) year from the date on which the subdivision approval is given to the application. An extension beyond that time may be granted by the City of Edmonton.

Please be advised that the Subdivision Authority will not endorse the plan of subdivision or other instrument until the appeal period as prescribed by the Municipal Government Act has lapsed. An appeal may be lodged in accordance to Section 678 of the Municipal Government Act with the Subdivision and Development Appeal Board, 10019 - 103 Avenue NW, Edmonton Alberta, T5J 0G9, within 14 days from the date of the receipt of this decision. The date of receipt of the decision is deemed to be seven (7) days from the date the decision is mailed.

The Subdivision Authority received comments from adjacent landowners and community members. The application complies with the regulations set out in the Edmonton Zoning Bylaw, the land is serviceable, and the proposal advances a more compact urban form. The Subdivision Authority is of the opinion, after considering factors set out in Section 9 of the Matters Related to Subdivision and Development Regulation and the comments from adjacent landowners, that the land is suitable for the purpose for which the subdivision is intended.

Regards,

Blair McDowell Subdivision Authority

BM/tn/Posse #510557756-001

Enclosures

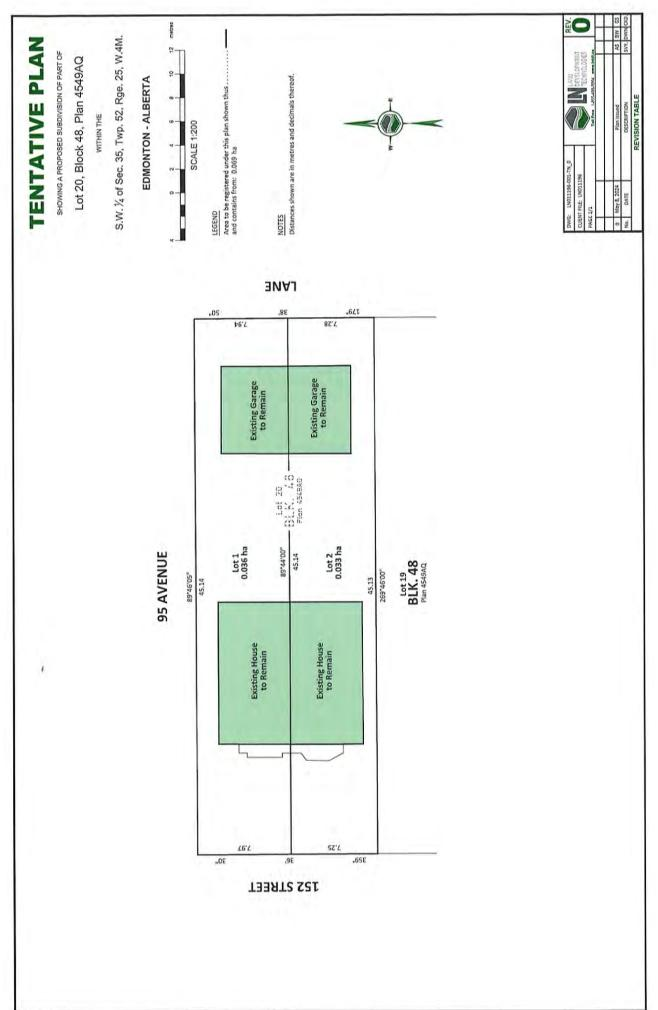
•

## Next Steps for Subdivision Approval

• The next step in the subdivision process is to have a legal instrument prepared (ie. Plan of Survey) in order to register the approved subdivision. The legal instrument is then forwarded to the City for endorsement along with the endorsement fee (\$715.00 - 2024 Fees Schedule) and subsequently released to the applicant for registration at the Land Titles Office.

# Building / Site

• The owner shall ensure that any change in property boundaries does not cause any structures on site to become non-compliant with the Safety Codes Act and the Alberta Building Code. Permits may be required for such changes. Please contact 311 for more information.





6th Floor, Edmonton Tower 10111 – 104 Avenue NW Edmonton, Alberta T5J 0J4

June 20, 2024

File No. LDA24-0204

Satt Engineering Ltd. 206 - 3132 Parsons Road NW Edmonton, AB T6N 1L6

ATTENTION: Floyd Strochinski

RE: Tentative plan of subdivision to create separate titles for a semi-detached dwelling on Lot 32, Block 8, Plan 4014 HW, located south of 88 Avenue NW and west of 76 Street NW; **IDYLWYLDE** 

The Subdivision by Plan is APPROVED on June 20, 2024, subject to the following conditions:

- that the owner make satisfactory arrangements with EPCOR Water Services Inc. and EPCOR Drainage Services for the provision of separate services (water and sewer) to the proposed lots; and
- 2. that the owner pay all outstanding property taxes prior to the endorsement of the plan of survey.

Enclosure I is an attachment of the major advisements throughout the subdivision process. Enclosure II is a map of the subdivision and identifies major conditions and advisements of this approval.

Please be advised that the approval is valid for one (1) year from the date on which the subdivision approval is given to the application. An extension beyond that time may be granted by the City of Edmonton.

Please be advised that the Subdivision Authority will not endorse the plan of subdivision or other instrument until the appeal period as prescribed by the Municipal Government Act has lapsed. An appeal may be lodged in accordance to Section 678 of the Municipal Government Act with the Subdivision and Development Appeal Board, 10019 - 103 Avenue NW, Edmonton Alberta, T5J 0G9, within 14 days from the date of the receipt of this decision. The date of receipt of the decision is deemed to be seven (7) days from the date the decision is mailed.

The Subdivision Authority did not receive comments from adjacent landowners. The application complies with the regulations set out in the Edmonton Zoning Bylaw, the land is serviceable, and the proposal advances a more compact urban form. The Subdivision Authority is of the opinion, after considering factors set out in Section 9 of the Matters Related to Subdivision and Development Regulation, that the land is suitable for the purpose for which the subdivision is intended.

Regards,

Blair McDowell Subdivision Authority

BM/tn/Posse #509326902-001

#### Next Steps for Subdivision Approval

• The next step in the subdivision process is to have a legal instrument prepared (ie. Plan of Survey) in order to register the approved subdivision. The legal instrument is then forwarded to the City for endorsement along with the endorsement fee (\$715.00 - 2024 Fees Schedule) and subsequently released to the applicant for registration at the Land Titles Office.

# **Transportation**

- There are existing boulevard trees adjacent to the site that must be protected during construction. For information about tree protection please refer to the City of Edmonton's website (search "Trees and Construction").
- Any and all costs associated with tree work requests (removal, pruning or other) and/or remediation from damages are borne on to the proponent as per the Corporate Tree Management Policy (C456C). All work is to be carried out by Urban Forestry who can be contacted at citytrees@edmonton.ca. Removal of City of Edmonton trees must follow the Live Tree Removal Guidelines which include community notice and value compensation.
- Access for future development must be to the adjacent alley as per the General Regulations (Section 6.1) in the 2.10 RS Small Scale Residential Zone of Zoning Bylaw 20001.

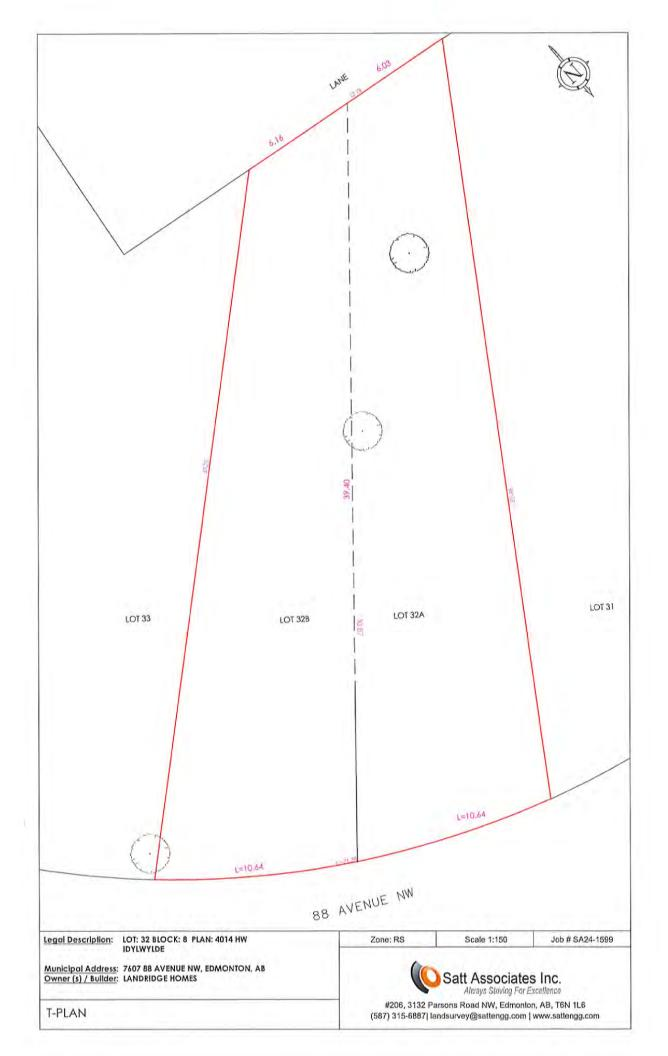
#### Building / Site

• The owner shall ensure that any change in property boundaries does not cause any structures on site to become non-compliant with the Safety Codes Act and the Alberta Building Code. Permits may be required for such changes. Please contact 311 for more information.

# <u>Servicing</u>

- The owner is required to make satisfactory arrangements for, and pay all costs associated with separate servicing to each lot, as well as the modification, relocation and/or removal of existing services. For further information, please contact: EPCOR Distribution & Transmission Inc. (780-412-4000), TELUS Communications (Edmonton) Inc. (Real Estate Division [Rights of Way] 780-508-2456), ATCO Gas (780-424-5222), and EPCOR Drainage Services (Water and Sewer Servicing 780-496-5444).
- The existing services (water and sanitary) are adjacent to Lot 32 off the lane. As per the EPCOR Drainage Services Bylaw and the EPCOR Water Services and Wastewater Treatment Bylaw, these services cannot cross the proposed property line.
- There is a deficiency in on-street hydrant spacing adjacent to the property. The applicant/owner is advised to review on-site fire protection requirements to ensure adequate coverage (contact EPCOR Water at 780-412-3955).
- There is an existing power pole that may interfere with access to the proposed Lot 32B. Subdivision Planning recommends that the applicant/owner contact EPCOR Distribution & Transmission to confirm whether this pole will inhibit alley access to the site, which may result in a delay with the issuance of the Development Permit. Contact EPCOR Customer Engineering Services for more information (ces@epcor.com or 780-412-3128).

Overhead power lines are located on or adjacent to the subject site. It is important to prevent structural conflicts with electrical equipment. At the Development Permit stage, power poles, transformers, and other electrical equipment near the subject site must be included on all site plans and drawings. If a structure is greater than 5.5 m in height and has a setback of 4.5 m or less from the property line, please advise EPCOR Power's Customer Engineering Services (CES@epcor.com or 780-412-3128). They will provide feedback from a safety perspective, to help ensure Alberta Electrical Utility Code clearance requirements are achieved. For more information, refer to EPCOR Power's website at www.epcor.com (search "Building Structures and Power Equipment Clearances").





6th Floor, Edmonton Tower 10111 – 104 Avenue NW Edmonton, Alberta T5J 0J4

June 20, 2024

File No. LDA24-0206

Joshua Vani 8911 - 81 Avenue NW Edmonton, AB T6C 0W7

#### ATTENTION: Joshua Vani

RE: Tentative plan of subdivision to create separate titles for a semi-detached dwelling on Lot J, Block 17A, Plan 8370 ET, located south of 81 Avenue NW and west of 89 Street NW; **KING EDWARD PARK** 

#### The Subdivision by Plan is APPROVED on June 20, 2024, subject to the following conditions:

- that the owner enter into a Servicing Agreement with the City of Edmonton for the payment of the applicable drainage assessments, pursuant to Section 655 of the Municipal Government Act (contact development.coordination@edmonton.ca); and
- that the owner pay all outstanding property taxes prior to the endorsement of the plan of survey.

Enclosure I is an attachment of the major advisements throughout the subdivision process. Enclosure II is a map of the subdivision and identifies major conditions and advisements of this approval.

Please be advised that the approval is valid for one (1) year from the date on which the subdivision approval is given to the application. An extension beyond that time may be granted by the City of Edmonton.

Please be advised that the Subdivision Authority will not endorse the plan of subdivision or other instrument until the appeal period as prescribed by the Municipal Government Act has lapsed. An appeal may be lodged in accordance to Section 678 of the Municipal Government Act with the Subdivision and Development Appeal Board, 10019 - 103 Avenue NW, Edmonton Alberta, T5J 0G9, within 14 days from the date of the receipt of this decision. The date of receipt of the decision is deemed to be seven (7) days from the date the decision is mailed.

The Subdivision Authority did not receive comments from adjacent landowners. The application complies with the regulations set out in the Edmonton Zoning Bylaw, the land is serviceable, and the proposal advances a more compact urban form. The Subdivision Authority is of the opinion, after considering factors set out in Section 9 of the Matters Related to Subdivision and Development Regulation, that the land is suitable for the purpose for which the subdivision is intended.

Regards,

Blair McDowell Subdivision Authority

BM/tn/Posse #513364031-001

## Next Steps for Subdivision Approval

• The next step in the subdivision process is to have a legal instrument prepared (ie. Plan of Survey) in order to register the approved subdivision. The legal instrument is then forwarded to the City for endorsement along with the endorsement fee (\$715.00 - 2024 Fees Schedule) and subsequently released to the applicant for registration at the Land Titles Office.

# **Transportation**

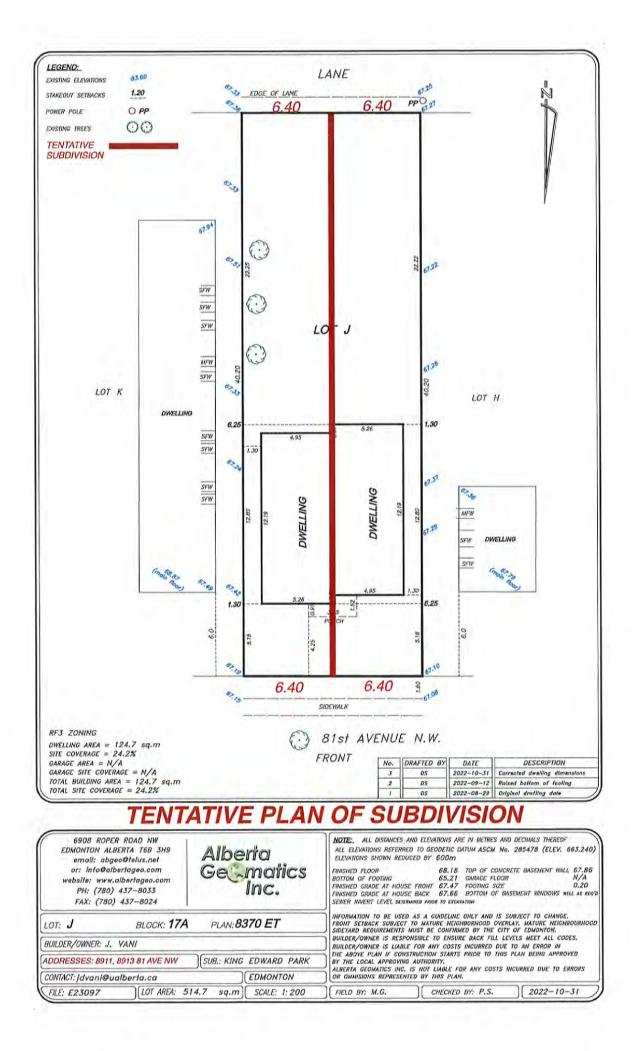
- There are existing boulevard trees adjacent to the site that must be protected during construction. For information about tree protection please refer to the City of Edmonton's website (search "Trees and Construction").
- Any and all costs associated with tree work requests (removal, pruning or other) and/or remediation from damages are borne on to the proponent as per the Corporate Tree Management Policy (C456C). All work is to be carried out by Urban Forestry who can be contacted at citytrees@edmonton.ca. Removal of City of Edmonton trees must follow the Live Tree Removal Guidelines which include community notice and value compensation.
- Access for future development must be to the adjacent alley as per the General Regulations (Section 6.1) in the 2.10 RS Small Scale Residential Zone of Zoning Bylaw 20001.

# **Building / Site**

• The owner shall ensure that any change in property boundaries does not cause any structures on site to become non-compliant with the Safety Codes Act and the Alberta Building Code. Permits may be required for such changes. Please contact 311 for more information.

# **Servicing**

- There is a deficiency in on-street hydrant spacing adjacent to the property. The applicant/owner is advised to review on-site fire protection requirements to ensure adequate coverage (contact EPCOR Water at 780-412-3955).
- There is an existing power pole that may interfere with access to the proposed east Lot. Subdivision Planning recommends that the applicant/owner contact EPCOR Distribution & Transmission to confirm whether this pole will inhibit alley access to the site, which may result in a delay with the issuance of the Development Permit. Contact EPCOR Customer Engineering Services for more information (ces@epcor.com or 780-412-3128).
- Overhead power lines are located on or adjacent to the subject site. It is important to prevent structural conflicts with electrical equipment. At the Development Permit stage, power poles, transformers, and other electrical equipment near the subject site must be included on all site plans and drawings. If a structure is greater than 5.5 m in height and has a setback of 4.5 m or less from the property line, please advise EPCOR Power's Customer Engineering Services (CES@epcor.com or 780-412-3128). They will provide feedback from a safety perspective, to help ensure Alberta Electrical Utility Code clearance requirements are achieved. For more information, refer to EPCOR Power's website at www.epcor.com (search "Building Structures and Power Equipment Clearances").





6th Floor, Edmonton Tower 10111 – 104 Avenue NW Edmonton, Alberta T5J 0J4

June 20, 2024

File No. LDA24-0208

Hagen Surveys (1982) Ltd. 2107 87 Avenue NW Edmonton AB T6P 1L5

#### ATTENTION: Jordan Widmer

RE: Tentative plan of subdivision to create separate titles for a semi-detached dwelling on Lot 20, Block 18, Plan RN64, located north of 120 Avenue NW and east of 127 Street NW; **PRINCE CHARLES** 

The Subdivision by Plan is APPROVED on June 20, 2024, pursuant to Section 654 of the Municipal Government Act and subject to the following condition:

- that the owner dedicate road right of way for a 6 m x 6 m corner cut to the satisfaction of Subdivision and Development Coordination, as shown on Enclosure II; and.
- that the owner pay all outstanding property taxes prior to the endorsement of the plan of survey.

Enclosure I is an attachment of the major advisements throughout the subdivision process. Enclosure II is a map of the subdivision and identifies major conditions and advisements of this approval.

Please be advised that the approval is valid for one (1) year from the date on which the subdivision approval is given to the application. An extension beyond that time may be granted by the City of Edmonton.

Please be advised that the Subdivision Authority will not endorse the plan of subdivision or other instrument until the appeal period as prescribed by the Municipal Government Act has lapsed. An appeal may be lodged in accordance to Section 678 of the Municipal Government Act with the Subdivision and Development Appeal Board, 10019 - 103 Avenue NW, Edmonton Alberta, T5J 0G9, within 14 days from the date of the receipt of this decision. The date of receipt of the decision is deemed to be seven (7) days from the date the decision is mailed.

The Subdivision Authority did not receive comments from adjacent landowners. The application complies with the regulations set out in the Edmonton Zoning Bylaw, the land is serviceable, and the proposal advances a more compact urban form. The Subdivision Authority is of the opinion, after considering factors set out in Section 9 of the Matters Related to Subdivision and Development Regulation, that the land is suitable for the purpose for which the subdivision is intended.

Regards,

Blair McDowell Subdivision Authority

BM/kr/Posse #513345146-001

#### Next Steps for Subdivision Approval

• The next step in the subdivision process is to have a legal instrument prepared (ie. Plan of Survey) in order to register the approved subdivision. The legal instrument is then forwarded to the City for endorsement along with the endorsement fee (\$715.00 - 2024 Fees Schedule) and subsequently released to the applicant for registration at the Land Titles Office.

### **Transportation**

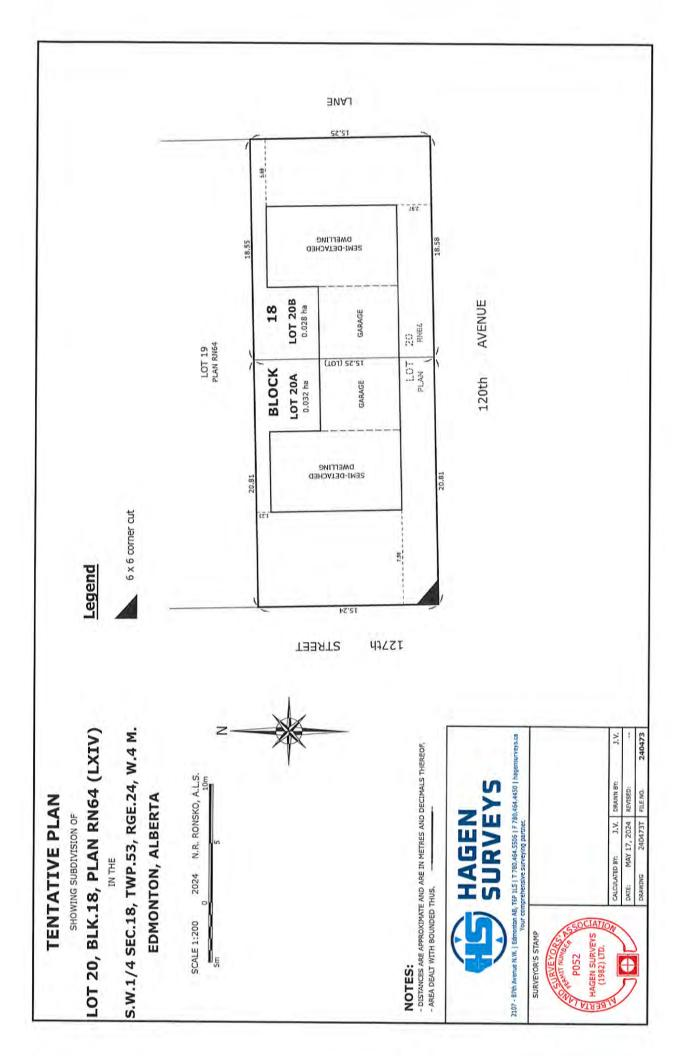
- There are existing boulevard trees adjacent to the site that must be protected during construction. For information about tree protection please refer to the City of Edmonton's website (search "Trees and Construction").
- Any and all costs associated with tree work requests (removal, pruning or other) and/or remediation from damages are borne on to the proponent as per the Corporate Tree Management Policy (C456C). All work is to be carried out by Urban Forestry who can be contacted at citytrees@edmonton.ca. Removal of City of Edmonton trees must follow the Live Tree Removal Guidelines which include community notice and value compensation.
- Access for future development must be to the adjacent alley as per the General Regulations (Section 6.1) in the 2.10 RS Small Scale Residential Zone of Zoning Bylaw 20001.

# Building / Site

• The owner shall ensure that any change in property boundaries does not cause any structures on site to become non-compliant with the Safety Codes Act and the Alberta Building Code. Permits may be required for such changes. Please contact 311 for more information.

# Servicing

- The owner is required to make satisfactory arrangements for, and pay all costs associated with separate servicing to each lot, as well as the modification, relocation and/or removal of existing services. For further information, please contact: EPCOR Distribution & Transmission Inc. (780-412-4000), TELUS Communications (Edmonton) Inc. (Real Estate Division [Rights of Way] 780-508-2456), ATCO Gas (780-424-5222), and EPCOR Drainage Services (Water and Sewer Servicing 780-496-5444).
- The proposed lots both have existing services (water and sanitary). They enter the proposed lots off of the lane approximately 19.5 m west of the east property line of Lot 20 and approximately 9.4 m north of the south property line of Lot 20. As per the EPCOR Drainage Services Bylaw and the EPCOR Water Services and Wastewater Treatment Bylaw, these services cannot cross the proposed property line.



Thursday, June 13, 2024

10:00 am.



# SUBDIVISION AUTHORITY MINUTES

# **MEETING NO. 24**

PRESENT Blair McDowell, Chief Subdivision Officer						
1.	ADOPTION OF AG	ADOPTION OF AGENDA				
MOVED		Blair McDowell				
		That the Subdivision Authority Agenda for the June 13, 2 adopted.	024 meeting be			
FOR THE MOTION		Blair McDowell	CARRIED			
2.	ADOPTION OF MI	NUTES				
MOVEI	)	Blair McDowell	40000000000000000000000000000000000000			
		That the Subdivision Authority Minutes for the June 06, 2024 meeting be adopted.				
FOR THE MOTION		Blair McDowell	CARRIED			
3.	OLD BUSINESS					
4.	NEW BUSINESS					
1.	LDA23-0349 491457643-001	Tentative plan of subdivision to create one additional industrial lot from Lot 31, Block 25, Plan 972 1862, located north of 125 Avenue NW and west of 57 Street NW; <b>INDUSTRIAL HEIGHTS</b>				
MOVED		Blair McDowell				
		That the application for subdivision be Approved.				
FOR THE MOTION		Blair McDowell	CARRIED			
2.	LDA24-0163	Tentative plan of subdivision to create one (1) Public Utili	ty (PUL) lot from the			
	507542910-001	NE-7-53-25-4 and SE-7-53-25-4, located south of 114 Avenue NW and east of				
		Winterburn Road NW; WINTERBURN INDUSTRIAL AREA EAST				
MOVED	)	Blair McDowell				
		That the application for subdivision be Approved.				
FOR THE MOTION		Blair McDowell	CARRIED			
3.	LDA23-0391	Tentative plan of subdivision to create separate titles for a semi-detached				
	494506872-001	dwelling from Lot 4, Block 31, Plan 891 AJ, located south of 93 Avenue NW and west of 152 Street NW; <b>SHERWOOD</b>				

MOVED		Blair McDowell			
		That the application for subdivision be Approved.			
FOR THE MOTION		Blair McDowell	CARRIED		
4.	LDA24-0166	Tentative plan of subdivision to create one (1) additional res			
	507352636-001	Lot 5, Block 5, Plan 642 KS, located north of 110 Avenue N			
		Street NW; MAYFIELD			
MOVED		Blair McDowell	5.95		
		That the application for subdivision be Approved.			
FOR THE MOTION		Blair McDowell	CARRIED		
5.	LDA24-0191	Tentative plan of subdivision to create one (1) additional res			
	508153368-001	Lot 220, Block 7, Plan 7540 AH, located north of 108 Aven			
		108 Street NW; CENTRAL MCDOUGALL			
MOVED		Blair McDowell	**************************************		
		That the application for subdivision be Approved.			
FOR THI	E MOTION	Blair McDowell	CARRIED		
6.	LDA24-0193	Tentative plan of subdivision to create separate titles for a se			
	508989461-001				
		and west of 83 Street NW; KING EDWARD PARK			
MOVED		Blair McDowell			
		That the application for subdivision be Approved.			
FOR THE MOTION		Blair McDowell	CARRIED		
7.	LDA24-0194	Tentative plan of subdivision to create separate titles for a se			
	508990021-001	dwelling from Lot 9, Block 21, Plan 1738 HW, located north of 81 Avenue			
		NW and west of 83 Street NW; KING EDWARD PARK			
MOVED		Blair McDowell			
		That the application for subdivision be Approved.			
FOR THE MOTION		Blair McDowell	CARRIED		
8.	LDA24-0195	Tentative plan of subdivision to create one (1) additional res			
	508841581-001	Lot 29, Block 8, Plan 6773 MC, located south of 39A Avenu			
		Aspen Drive West NW; ASPEN GARDENS			
MOVED		Blair McDowell	· · · · · · · · · · · · · · · · · · ·		
		That the application for subdivision be Approved.			
FOR THE MOTION		Blair McDowell	CARRIED		
5.	ADJOURNMENT				
	The meeting adjourned	1 at 10:05 a m			