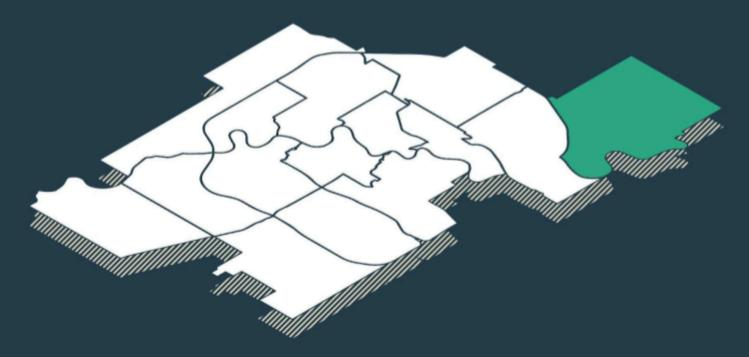
HORSE HILL DISTRICT PLAN

€dmonton



Charter Bylaw 24004

Table of Contents

Lā	Land Acknowledgement					
1	Intro	oduction to District Plans	5			
	1.1	How to Use This District Plan	6			
	1.2	Authority and Relationship to Other Plans	8			
	1.3	Relationship with the Zoning Bylaw	9			
	1.4	Amendments	9			
2	Dist	rict Context	10			
	2.1	Physical Context	. 10			
	2.2	Historical Context	.11			
		Map 1: Heritage and Culture	.13			
	2.3	Development Context	14			
3	Dist	rict Systems and Networks	. 16			
	3.1	Activating and Phasing Growth	. 16			
		Table 1: Anticipated District Population and Employment Numbers	16			
		Map 2: Activating and Phasing Growth to 1.25 Million	19			
	3.2	Planning and Design	. 20			
		Map 3: Nodes and Corridors	. 22			
		Map 4: Land Use Concept to 1.25 Million	.23			
		Map 5: Open Space and Natural Areas to 1.25 Million	24			
	3.3	Mobility	. 25			
		Map 6: Active Transportation to 1.25 Million	.26			
		Map 7: Transit to 1.25 Million	27			
4	Area	a-Specific Policy	. 28			
		Map 8: Area-Specific Policy Subareas	29			
		Table 2: Area-Specific Policy Table	30			



Land Acknowledgement

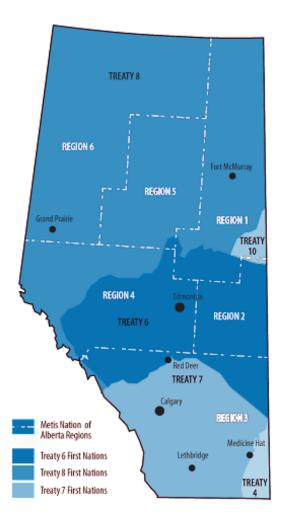
The lands on which Edmonton sits and the North Saskatchewan River that runs through it have been sites of natural abundance, ceremony and culture, travel and rest, relationship building, making and trading for Indigenous peoples since time immemorial.

Edmonton is located within Treaty 6 Territory and within the Métis homeland. We acknowledge this land as the traditional territories of many First Nations such as the Nehiyaw (Cree), Denesuliné (Dene), Nakota Sioux (Stoney), Anishinaabe (Saulteaux) and Niitsitapi (Blackfoot). We also acknowledge this place as the home of one of the largest communities of Inuit south of the 60th parallel.

Where Edmonton has been a gathering place for Indigenous Peoples for thousands of years, iyiniw iskwewak wihtwawin (the committee of Indigenous matriarchs) have gifted traditional names to the City of Edmonton's naming committee to honour these sacred places in Edmonton and to preserve the history for future generations. The Horse Hill District is located within the Edmonton wards named Dene.

Visit <u>edmonton.ca/wardboundaryreview</u> for more information about the origins of this gifted traditional Indigenous ward names and its pronunciation.

The City of Edmonton owes its strength and vibrancy to these lands and the diverse Indigenous peoples whose ancestors' footsteps have marked this territory as well as settlers from around the world who continue to be welcomed here and call Edmonton home. Together, we call upon all our collective honoured traditions and spirits to work in building a great city for today and future generations.



Introduction to District Plans

The City Plan sets the direction for how Edmonton will become a healthy, urban and climate-resilient city of two million people that supports a prosperous region. The City Plan's vision for growth is facilitated through its District Network which identifies 15 **Districts** across Edmonton.

A **District** is a collection of neighbourhoods that contains most of the services and amenities Edmontonians need to meet their daily needs and live more locally. Each **District** has a unique District Plan created to reflect its location within the city and the residential and non-residential opportunities within it.

District Plans are key in bringing The City Plan's "Community of Communities" vision to life by laying the foundation for 15-minute communities. This vision is for new and current residents to have access to more housing, recreation, education and employment opportunities in all 15 Districts, and to have more travel options within and across **Districts**.

The City Plan describes four interim population horizons as the city grows to two million people. District Plans align with The City Plan and provide details for the first population horizon of 1.25 million people where possible.

There are 16 District Plan bylaws:

- **District Policy:** applies to all **Districts** and provides city-wide policy direction.
- **15 District Plans:** explains how each **District** will change over time, shows in maps where to apply the District Policy and provides specific policies for areas within the **District** as needed.



The <u>District Policy</u> and District Plans are policy documents that will be used to guide change toward The City Plan's vision. The District Policy translates The City Plan's policy direction. Meanwhile, the District Plans reflect the map information in The City Plan and show where to apply the District Policy. Both documents focus on The City Plan's Planning and Design, Mobility and Managing Growth Systems, and their underlying physical networks such as land use, transportation and development pattern areas.

Together, the District Policy and District Plan will inform city-building decisions by civic administration, businesses, community organizations and residents. They will be amended over time to address the needs of Edmonton's growing population. More detailed information may be added to the District Policy or individual District Plans as additional planning work is completed. Information specific to the 1.25 million population horizon will also be replaced with new directions as it becomes available.

1.1 How to Use This District Plan

This District Plan and the <u>District Policy</u> must be read together for complete planning direction. The District Policy provides policy direction by topic or land use category for all **Districts**, and includes a glossary that defines key terms. District Plans show where these topics and categories apply within their **District** using a series of maps. District Plans also include additional policies for specific areas within the **District**. Key terms are capitalized and bolded throughout the District Policy and District Plan.

Steps 1 to 5 below outline how to use this District Plan and District Policy:



Step 1: Read Section 1: Introduction to District Plans

<u>Section 1: Introduction to District Plans</u> explains the authority and relationship between District Plans, the District Policy and other plans, bylaws and guidelines.



Step 2: Determine where other statutory plans are in effect

Determine if any existing statutory plans (Area Structure Plans, Area Redevelopment Plans, or other local plans) are in effect by referencing Map 8: Area-Specific Policy Subareas in Section 4: Area-Specific Policy of the District Plan. These statutory plans will guide rezoning, subdivision and development permit decisions for locations within their boundaries, and the District Plan will guide any potential plan amendments.



Step 3: Consult the District Policy and the District Plan together

Where no other statutory plan is in effect, District Plans and the District Policy will guide rezoning, subdivision and development permit decisions. Consult the District Policy for applicable policies and the glossary of terms. For detailed information on where and how the District Policy applies, consult the applicable District Plan.

The District Policy explains 'what', and the District Plan explains 'where'.



Step 4: Review the planning direction in the District Plan

<u>Section 3: District Systems and Networks</u> describes how the **District** is intended to grow and physically change by showing The City Plan's planned systems and networks, and the investments that are planned to support this change as Edmonton reaches 1.25 million people.

- Map 1: Heritage and Culture
- Map 2: Activating and Phasing Growth to 1.25 Million
- Map 3: Nodes and Corridors
- Map 4: Land Use Concept to 1.25 Million
- Map 5: Open Space and Natural Areas to 1.25 Million
- Map 6: Active Transportation to 1.25 Million
- Map 7: Transit to 1.25 Million

Section 2: District Context

describes where the **District** is located within the city, how the **District** came to be and what is located within the **District**.



Step 5: Review the area-specific policy in the District Plan

In <u>Section 4: Area-Specific Policy</u> of the District Plan, determine if any area-specific policies apply to smaller areas within the **District**. <u>Map 8: Area-Specific Policy Subareas</u> works together with <u>Table 2: Area-Specific Policy</u> to indicate locations where any area-specific policy applies. These policies are unique to the specific area outlined in **Map 8: Area-Specific Policy Subareas** and may be additional or exceptional to the direction in the District Policy.

All District Plan map symbols, locations, features and boundaries shall be interpreted as approximate unless otherwise specified within the plan. If the interpretation varies, consult the <u>District Policy</u> for further direction. The Transit Network and other infrastructure works are subject to further technical study and refinement.

District Plans must be read in conjunction with The City Plan and other policies, strategies and guidelines established by the City of Edmonton. References to applicable strategies and guidelines are included but are not comprehensive. For a complete review of the City of Edmonton's applicable policies and guidelines regarding individual development proposals or projects, consult your neighbourhood planner by visiting **edmonton.ca/plansineffect**.

1.2 Authority and Relationship to Other Plans

District Plans and the **District Policy** are additional statutory plans, as described under Section 635.1 of the Municipal Government Act, as amended by the City of Edmonton Charter 2018 Regulation, AR 39/2018 and have been prepared in accordance with Section 636 of the Municipal Government Act. Section 635.1 can be located under Section 4(33) of the City of Edmonton Charter, 2018 Regulation.

District Plans are subject to **The City Plan**, the City of Edmonton's combined Municipal Development Plan and Transportation Master Plan. In the event of a discrepancy, The City Plan shall prevail over the District Plans and District Policy.

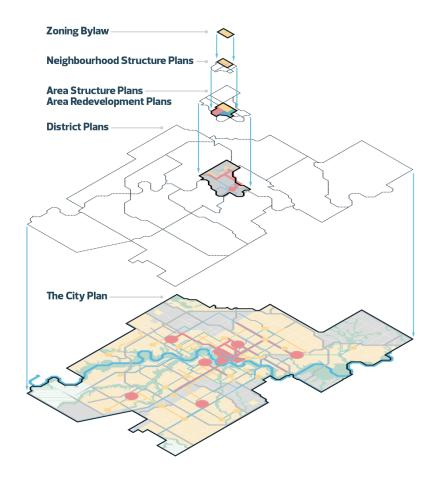
The relationship between District Plans, the District Policy and other statutory geographic plans (Area Structure Plans, Area Redevelopment Plans, or other local plans), other than The City Plan, is as follows:

Relationship • The District Plan and the District Policy will Areas with only a guide rezoning, subdivision and District Plan development permit decisions. • The other statutory plan will guide rezoning. subdivision and development permit decisions. • Amendments to the other statutory plan will Areas with a District be guided by direction in the District Plan and District Policy. Plan **and** another statutory plan • The planned density targets established in the other statutory plan will be maintained to ensure consistency with the **Edmonton Metropolitan Region Growth Plan.**

The creation of new statutory plans will be guided by the District Policy and the District Plan in effect.

In the event of a conflict between Table 2: Area-Specific Policy and the District Policy, **Table 2: Area-Specific Policy** shall prevail, except where it directs to a non-statutory document.

District Plans support the Edmonton Metropolitan Region Board's growth objectives. Area Structure Plans, Neighbourhood Structure Plans, Neighbourhood Area Structure Plans and other geographic plans will continue to provide guidance to ensure the orderly development of **Developing Areas** and **Future Growth** Areas.



1.3 Relationship with the Zoning Bylaw

District Plans, the <u>District Policy</u> and other applicable statutory plans, guidelines and policy direction will inform and guide decision-making for rezoning applications, development permit applications in situations where a discretionary development as defined in the <u>Zoning Bylaw</u> (Bylaw 20001) is being considered, and where a text amendment is proposed to the Zoning Bylaw.

City Council may designate an area as a Direct Control Zone in accordance with Section 641 of the Municipal Government Act. Direct Control Zones that were approved prior to the adoption of this bylaw, shall not be subject to the District Policy and applicable District Plan. Any Direct Control Zones approved following this date will be subject to, and must align with, the District Policy and the applicable District Plan.

1.4 Amendments

Amendments to District Plans may be proposed to reflect system or network updates, such as changes to land use, mobility, heritage resources, growth activation priorities or the repeal of statutory plans. Amendments to specific areas of a District Plan may be undertaken to provide additional policy direction as required. Where changes are required to accommodate a land development application, the applicant will be required to prepare the plan amendments in support of the application. Such amendments shall align with the general intent of policies outlined in the District Policy and The City Plan. All amendments to the plan must be presented as a proposed bylaw to City Council for consideration at a public hearing.

2 District Context

2.1 Physical Context

The Horse Hill District is located in the northeast area of Edmonton. Neighbouring municipalities include Sturgeon County to the north and the City of Fort Saskatchewan and Strathcona County to the east. Nearby **Districts** include the Northeast District. The Horse Hill District is shown in Map 1: Heritage and Culture, and includes the following neighbourhoods:

Residential Neighbourhoods

Industrial Neighbourhoods

- Evergreen
- Horse Hill Neighbourhood 1A
- Marquis

• Edmonton Energy and Technology Park

The Horse Hill District is generally bordered by 259 Avenue NW/NE (Highway 37) to the north, the North Saskatchewan River and 33 Street NE to the east, Anthony Henday Drive (Highway 216) to the south and the Canadian Forces Base Edmonton to the west.

The District includes Moran Lake and portions of the Horsehills Creek Ravine system which provides important ecological connections to the North Saskatchewan River Valley and Ravine System.

2.2 Historical Context

The land within the Horse Hill District is within the traditional territory of many First Nations, including the Nehiyaw (Cree), Denesuliné (Dene), Nakota Sioux (Stoney), Anishinaabe (Saulteaux) and Niitsitapi (Blackfoot). First Nations people lived on and used these lands for their needs long before European settlers arrived. The area is also part of the Métis homeland. Despite the long and complex relationship of Indigenous peoples with the area, little tangible evidence is visible on the landscape today due to colonial land development practices.

The City of Edmonton acknowledges and understands that Indigenous peoples must tell their own stories and histories from their own experiences and in their own voices. District Plans do not attempt to tell the stories of Indigenous peoples on this land as part of providing historical context to each **District**. Future growth and development should preserve, enhance and reflect the diverse heritage of local communities, First Nations and Métis peoples, cultural landscapes, and historical resources shown through stories, structures and spaces.

The Horse Hill area contained portions of the Victoria Trail, a commonly-used route by First Nation groups in pre-contact times. After missionaries established the Victoria Settlement in 1862—at what is now Pakan, Alberta— settlers used the Victoria Trail to travel to-and-from Edmonton.

The Horse Hill name originated from the area where the Hudson's Bay Company's Edmonton House horse guard was located in the 1800s. The area, where as many as 800 horses were maintained, was colonized by agricultural settlers beginning in the 1880s. A Municipal Historic Resource known as the Brick House, built in 1920, ties back to the area's agricultural past. In 1923, the first building at the Oliver Institution, now known as Alberta Hospital Edmonton, was built and originally provided mental health services to World War I veterans.

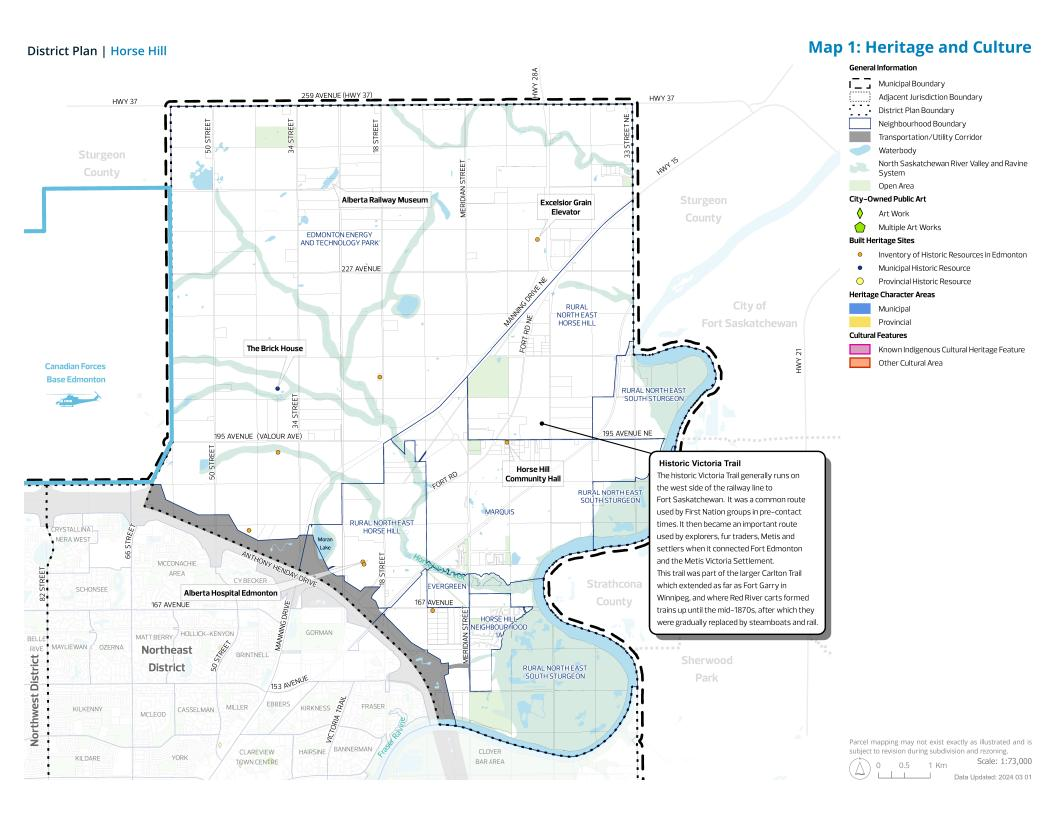
Gravel extraction had been taking place for decades in this area, but it wasn't until the 1970s that large-scale, non-agricultural uses were introduced, including Evergreen mobile home park and the Edmonton Institution, a maximum security federal penitentiary. After the City of Edmonton annexed the District's land area from Sturgeon County in 1982, additional development followed including two golf courses, the Nanaksar Gurdwara Gursikh Temple, the Quarry Ridge subdivision and Our Lady Queen of Peace Ranch.

Evergreen and large portions of the District were severely damaged by a destructive tornado in 1987. Most recently Our Lady Queen of Peace Ranch was acquired by the City of Edmonton for the new Northeast River Valley Park.

Map 1: Heritage and Culture identifies historical and culturally important locations for this District. While only formally recognized locations have been included, other informally known significant historical and cultural features from a wide range of groups, cultures and times exist in this area.

Map 1: Heritage and Culture

The Heritage and Culture map emphasizes the built heritage and cultural areas formally endorsed through existing City of Edmonton policies or initiatives. This map includes the City of Edmonton Public Arts Collection. It identifies areas or sites known by the City of Edmonton to have particular significance to Indigenous communities based on the City of Edmonton's engagement and relationships with Nations and communities. This map does not show the location of paleontological or archeological sites.



2.3 Development Context

Most of the land within the Horse Hill District is currently undeveloped and remains dedicated to food production given the area's rich Class I soils. Some residential and institutional uses exist within the southern, eastern and central areas of this District between Manning Drive and the North Saskatchewan River. East of Manning Drive are the established residential areas of the Evergreen community, as well as country and rural residential developments near Quarry Ridge. The longstanding Alberta Hospital is closer to Anthony Henday Drive (Highway 216).

The District is connected to several important regional transportation corridors and provincial highways including Anthony Henday Drive (Highway 216), Manning Drive/Highway 15, 17 Street (Highway 28A) and 259 Avenue (Highway 37), which connect this District to surrounding municipalities in the region. Alberta Transportation has identified a potential highway extension and river crossing project that will extend east from Manning Drive.

The Canadian National Rail crosses the District from its south-to-northeast boundaries and connects Edmonton to northeastern Alberta and Fort McMurray. This railway connection provides an important method of goods shipment from the Edmonton area to regional and international markets.

Canadian Forces Base Edmonton is located along the western boundary of the Horse Hill District. As such, the Edmonton Garrison Heliport Zoning Regulation introduces limitations on the District's northern land uses, heights, sizes, types of **Stormwater Management Facilities** and retained wetlands.

Environmentally sensitive areas in this District include the North Saskatchewan River Valley, Horsehills Creek and associated tributaries, Moran Lake and several natural tableland-forest patches and wetlands. These areas serve as habitats and corridors for wildlife, allowing movement within the region and beyond the District. The eroding banks and unstable soils of Horsehills Creek pose a significant development constraint as they limit the use of this creek system for any significant amount of stormwater drainage.

The Horse Hill District neighbourhoods, and Edmonton as a whole, are vulnerable to the impacts of a changing climate. The Horse Hill District is primarily made up of agricultural lands and includes the northern portion of the River Valley, the Horsehill Creek ravine system and wetlands and tableland-forest patches. These natural and agricultural areas on the boundary of the city are vulnerable to an increased threat of wildfire and extreme heat events as the climate changes. Changing temperatures, precipitation patterns and weather extremes may also impact wetlands and open water bodies as well as vegetation cover in the District. Actions laid out in Edmonton's climate strategies are helping to build resilience in communities across the city. Progress on adaptation action by the City of Edmonton is tracked through annual reporting.

Current Plans in Effect

In the Horse Hill District, the following statutory plans are in effect and provide additional planning and land use direction:

- Edmonton Energy and Technology Park Area Structure Plan 2010
- Horse Hill Area Structure Plan 2013
 - o Horse Hill Neighbourhood 1A Neighbourhood Structure Plan 2021
 - Marquis Neighbourhood Structure Plan 2015
- North Saskatchewan River Valley Area Redevelopment Plan 1985

These statutory plans are shown on Map 4: Land Use Concept to 1.25 Million and referenced in Section 4: Area-Specific Policy of this District Plan.

A portion of the North Saskatchewan River Valley and Ravine System is included within the boundary of this District Plan. It is guided by an overarching statutory plan for the North Saskatchewan River Valley and Ravine System that governs what and how development may take place, as well as the Ribbon of Green strategic plan. The latter is intended to help guide appropriate public use and enjoyment of the River Valley while protecting ecologically sensitive areas within the Horse Hill District and Edmonton city-wide.

The Edmonton Energy and Technology Park Area Structure Plan area, located west of Manning Drive, is one of four City-designated industrial areas. The Area Structure Plan provides a land use framework to facilitate the development of petrochemical, manufacturing, logistical, business and research uses, and includes all of the land in Edmonton that is part of Alberta's Industrial Heartland.

The Horse Hill Area Structure Plan area is located east of Manning Drive and provides development guidance for six residential neighbourhoods, which will include a mix of residential uses interspersed with commercial and business employment uses, parks, school sites and **Natural Areas**. There are two Neighbourhood Structure Plans located within the Horse Hill Area Structure Plan area: the Marquis Neighbourhood Structure Plan and Horse Hill Neighbourhood 1A Neighbourhood Structure Plan. These Neighbourhood Structure Plans were prepared in response to current and anticipated residential market demands in the Edmonton area. The remaining Neighbourhood Structure Plans within the Horse Hill Area Structure Plan are expected to be planned and developed according to market needs.

3 District Systems and Networks

District Plans are organized using the same systems and networks described in The City Plan. The systems are called Activating and Phasing Growth (Managing Growth), Planning and Design, and Mobility.

The features shown on Maps 1 to 7 guide decisions for the orderly growth of the Horse Hill District, including how land is used and supported by infrastructure. All three systems and their interconnections inform planning decisions for how the District will grow and change over time. All key terms (capitalized and bolded in black text) are defined in the glossary in the District Policy.

3.1 Activating and Phasing Growth

The Horse Hill District will grow and change as the city grows to 1.25 million people and beyond. This section outlines the District's anticipated population and employment growth and how the City of Edmonton will support this growth.

The City Plan expects population growth in the east portion of the District, primarily in the neighbourhoods of Marquis and Horse Hill Neighbourhood 1A. Growth will occur according to approved plans and future plans that support new development and are aligned with The City Plan and regional direction.

Employment growth is expected in the Horse Hill Centre **District Node**, in the south-central area of the District. Additionally, employment growth will occur in alignment with development of the Edmonton Energy and Technology Park.

Table 1: Anticipated District Population and Employment Numbers

Table 1 provides the anticipated population and employment numbers for the Horse Hill District at the 1.25 million and two million population horizons of The City Plan.

Table 1: Anticipated District Population and Employment Numbers

	Federal Census 2021*	City Plan 1.25 Million Population Horizon	City Plan 2 Million Population Horizon
District Population	3,000	7,000	78,000
District Employment	4,000	9,000	64,000

^{* 2021} figures are calculated with the 2021 Federal Census using census tract level data.

The District's look and feel will change as development projects are completed throughout its **Developing Areas**. Development and change will happen District-wide but more growth and higher-density development is expected to occur in the District's **Node**. Shifts in local demographics and changing economic conditions will also play roles in shaping the District's employment and population growth.

The City Plan establishes an approach to growth management to support Edmonton's growth in a socially, environmentally and fiscally responsible way. This District Plan identifies areas within the District where growth is prioritized and which public investments will encourage and support this growth, such as the Horse Hill Centre **District Node** and new neighbourhoods. The growth and infrastructure of new areas are described in greater detail in local plans, such as Area Structure Plans and Neighbourhood Structure Plans.

Both the public and private sectors have roles in initiating and advancing growth opportunities. The City of Edmonton may lead, facilitate and/or fund many of the initiatives and projects shown in the District Plan maps. Community, industry or intergovernmental-led projects will also be important to the District's success. Similarly, smaller local improvements that are not listed in this plan (e.g., street lighting, traffic calming, public space programming) can also support growth activation.

Priority Growth Areas are the Nodes and Corridors that are expected to experience more residential and commercial development (compared to other locations in the **Redeveloping Area**) as Edmonton grows to a population of 1.25 million residents. Investment in these areas is expected to contribute to The City Plan's implementation over the long term.

Prioritized investment is intended to support the development of **Nodes** and **Corridors** in line with The City Plan's phasing and activation approach. This approach combines The City Plan's activation treatments (Strategize, Invest, Nurture), The City Plan Levers of change (policy, partnerships, pricing, investment) and the anticipated dwelling unit growth to 1.25 million population horizon (see City Plan Maps 10A and 11A). It also allows the City of Edmonton and its city-building partners to align the timing and locations of investment.

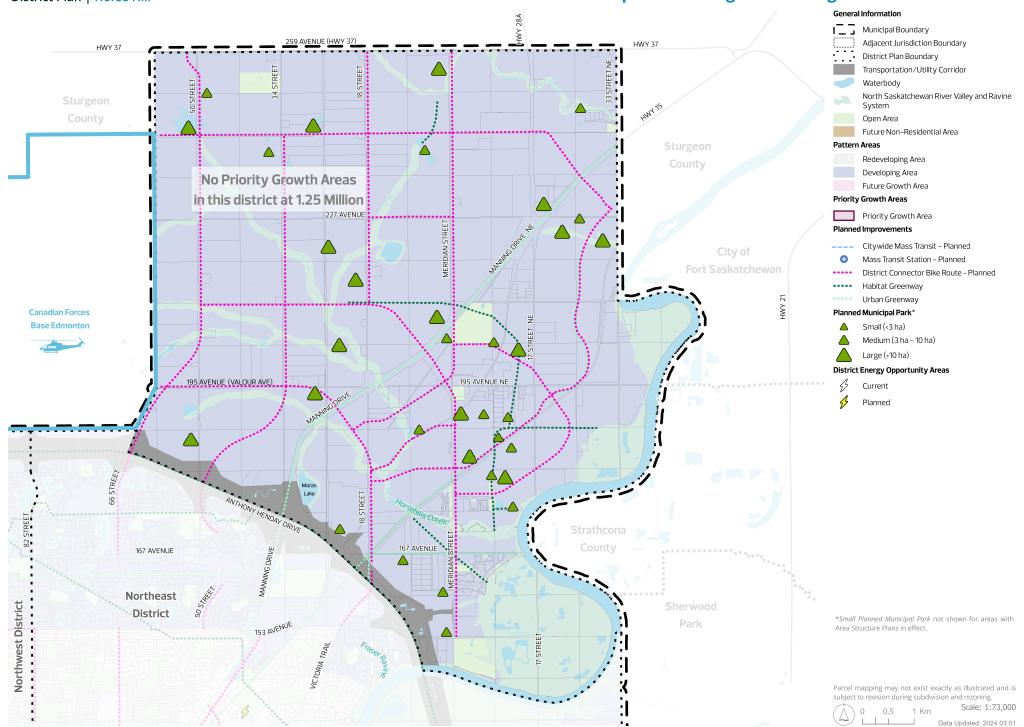
Not all Nodes and Corridors are considered Priority Growth Areas as Priority Growth Areas are concentrated in the Redeveloping **Areas** of the city until later population horizons.

There are no Priority Growth Areas in the Horse Hill District.

Map 2: Activating and Phasing Growth to 1.25 Million

The Activating and Phasing Growth to 1.25 Million map communicates development pattern areas, geographic growth priorities and the City of Edmonton's expected major actions to support Edmonton's growth to 1.25 million people. The map provides direction for investment in transit, Active Transportation and open spaces. This map also provides the locations of District Energy Opportunity **Areas** and **Priority Growth Areas** if they are located within the District. Further investments in utilities, transportation and community infrastructure that are not included on this map may occur.

Map 2: Activating and Phasing Growth to 1.25 Million



3.2 Planning and Design

The Planning and Design System is about using land to ensure opportunities for a variety of housing, employment and open spaces in each **District**. It also ensures that new development supports the City of Edmonton's goals and is appropriately designed for its context. The Planning and Design System within the District is made up of the following networks:

- The Nodes and Corridors Network establishes logical areas of focus for population and employment growth opportunities. While all areas of the city will densify over time, **Nodes** and **Corridors** are the best areas for intensive and large-scale development.
- The Non-Residential Opportunities Network includes commercial and industrial-focused areas, as well as major institutions, creating productive and desirable places to attract investment and talent to the city. This provides employment opportunities and encourages ongoing investment.
- The Green and Blue Network includes water bodies, open spaces, greenways and ecological connections throughout the city. It provides places to recreate, celebrate and recharge.

District Plan maps that show these networks include:

- Map 3: Nodes and Corridors
- Map 4: Land Use Concept to 1.25 Million
- Map 5: Open Space and Natural Areas to 1.25 Million

A strong Planning and Design System uses urban design principles to maintain and create desirable and unique places. This involves drawing upon local context (e.g., heritage structures, street-oriented shops, mobility networks, open spaces and **Natural Areas**) when designing new development.

Map 3: Nodes and Corridors

The Nodes and Corridors map elaborates on the conceptual Nodes and Corridors Network in The City Plan with more detail and geographic specificity. These **Nodes** and **Corridors** provide direction for areas of focus for population and employment growth. This map shows the full extent of the **Nodes** and **Corridors** for the city's growth to two million residents.

Map 4: Land Use Concept to 1.25 Million

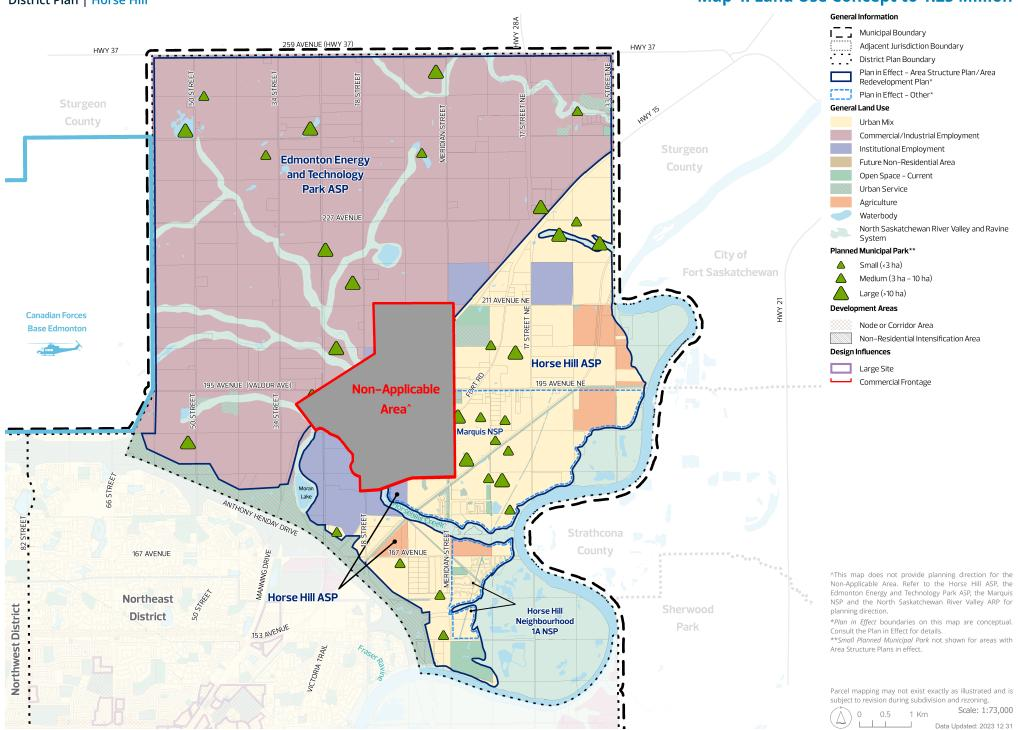
The Land Use Concept to 1.25 Million map provides direction on the general land use and design influences for redevelopment and new growth in Edmonton. While land use categories will generally be stable over the long run, this map references growth to 1.25 million people because certain areas will eventually need to change land uses to meet The City Plan's long-term vision (e.g., Future Growth Areas, commercial and industrial **Nodes** and **Corridors**).

Map 5: Open Space and Natural Areas to 1.25 Million

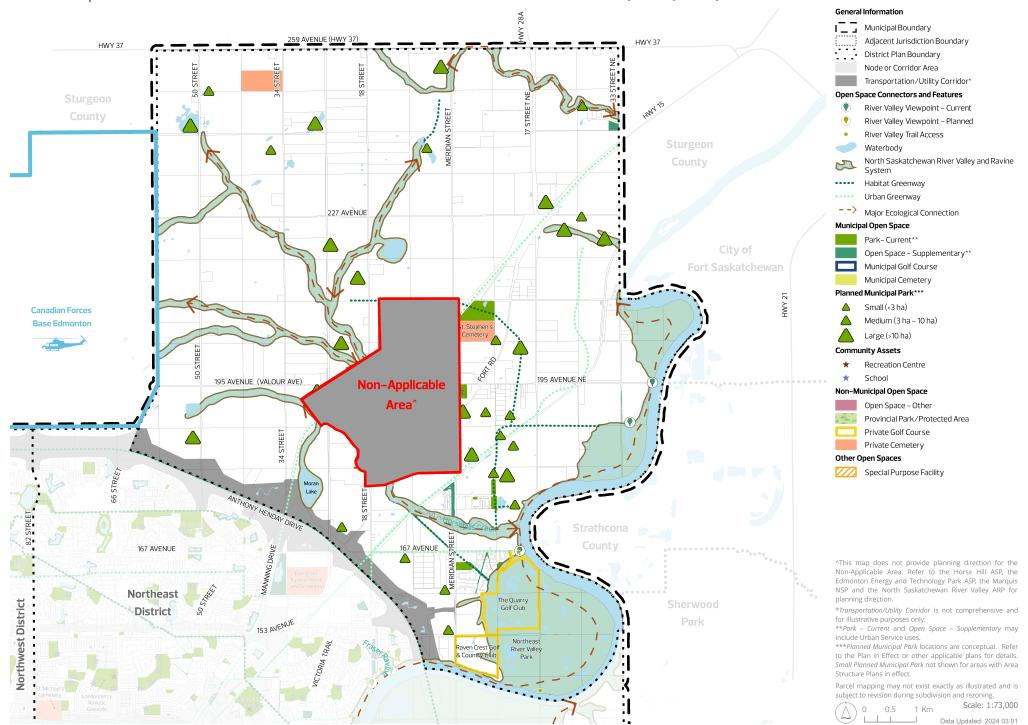
The Open Space and Natural Areas to 1.25 Million map provides more detailed and geographic-specific guidance on the implementation of the Green and Blue Network from The City Plan, including open space types and connections. The map features current and planned, public and privately owned open spaces and **Natural Areas**. Subject to the growth pattern, some of the planned open spaces identified in this map may be developed after Edmonton reaches 1.25 million people, and more open spaces and Natural Areas will be identified through subsequent planning work.

Map 3: Nodes and Corridors District Plan | Horse Hill **General Information** Municipal Boundary 259 AVENUE (HWY 37) Adjacent Jurisdiction Boundary HWY 37 District Plan Boundary Transportation/Utility Corridor Arterial Roadway Freeway/Expressway/Highway Waterbody North Saskatchewan River Valley and Ravine 243 AVENUE System 34 STREET Open Area Transit Mass Transit Station - Current 0 Mass Transit Station - Planned **Nodes and Corridors** 227 AVENUE Centre City Major Node District Node (G) Horse Hill Centre Primary Corridor Secondary Corridor 21 211 AVENUE **Canadian Forces** Letter/number labels as per The City Plan **Base Edmonton** 195 AVENUE NE 195 AVENUE (VALOUR AVE) Non-Applicable Area[^] ANTHONY HENDAY DRIVE 167 AVENUE 167 AVENUE ^This map does not provide planning direction for the Non-Applicable Area. Refer to the Horse Hill ASP, the Edmonton Energy and Technology Park ASP, the Marquis **Northeast** NSP and the North Saskatchewan River Valley ARP for **Northwest District** planning direction. District Note that some roadway alignments are conceptual. Refer 153 AVENUE to additional Plans in Effect, where applicable, for details. Parcel mapping may not exist exactly as illustrated and is subject to revision during subdivision and rezoning. Scale: 1:73,000 0.5 1 Km Data Updated: 2024 03 01

Map 4: Land Use Concept to 1.25 Million



Map 5: Open Space and Natural Areas to 1.25 Million



3.3 Mobility

The Mobility System is about moving people and goods in an efficient and accessible manner. For a city to be prosperous and vibrant, it needs an integrated transportation network that offers its residents a variety of mobility options, enabling them to access what they need. The system should transition to a low-carbon future and facilitate opportunity, connection and health while being safe, inclusive and barrier-free for all users. The Mobility System is made up of the following networks:

- The Active Transportation Network creates critical connections using walking, rolling or biking, allowing people to access destinations, amenities, daily needs and recreational opportunities.
- The Transit Network provides connectivity city-wide, **District**-wide and regionally, prioritizing accessible, reliable and safe services.
- The Roadway and Goods Movement Network will facilitate economic development, provide access to business and employment, and support regional connection and prosperity. The network includes all Arterial Roadways, expressways, freeways and provincial highways as identified in The City Plan.

District Plan maps that show these networks include:

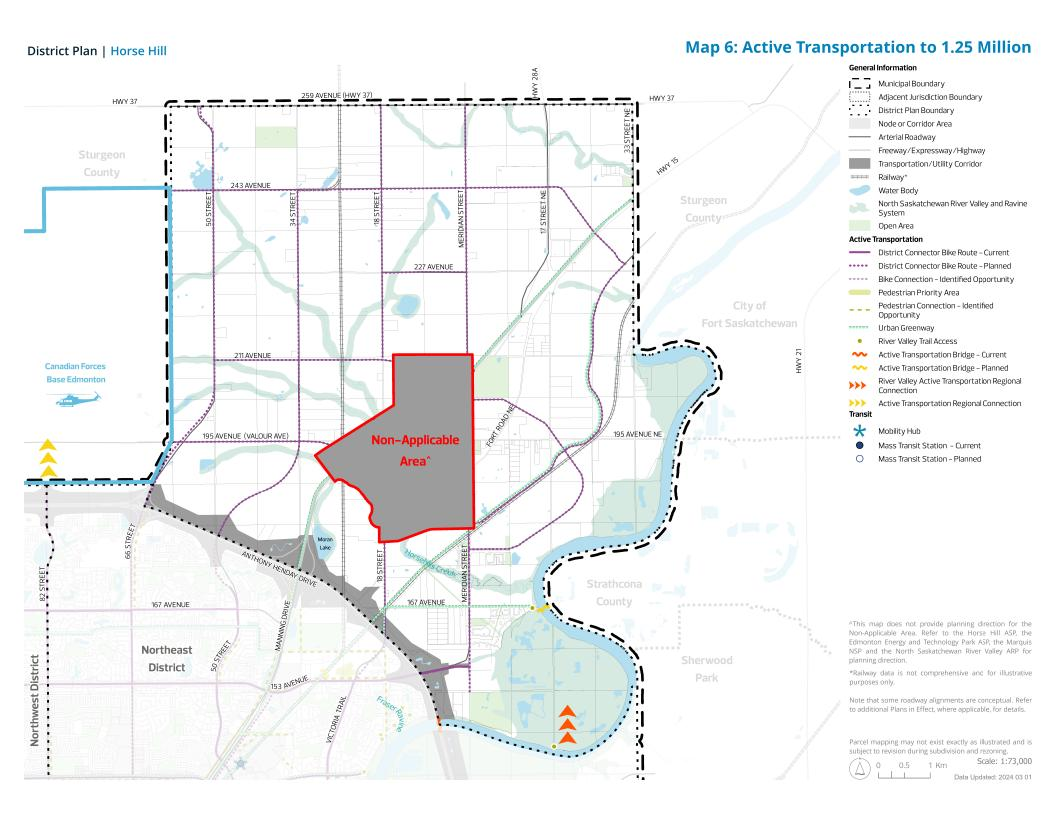
- **Map 3: Nodes and Corridors**
- Map 6: Active Transportation to 1.25 Million
- **Map 7: Transit to 1.25 Million**

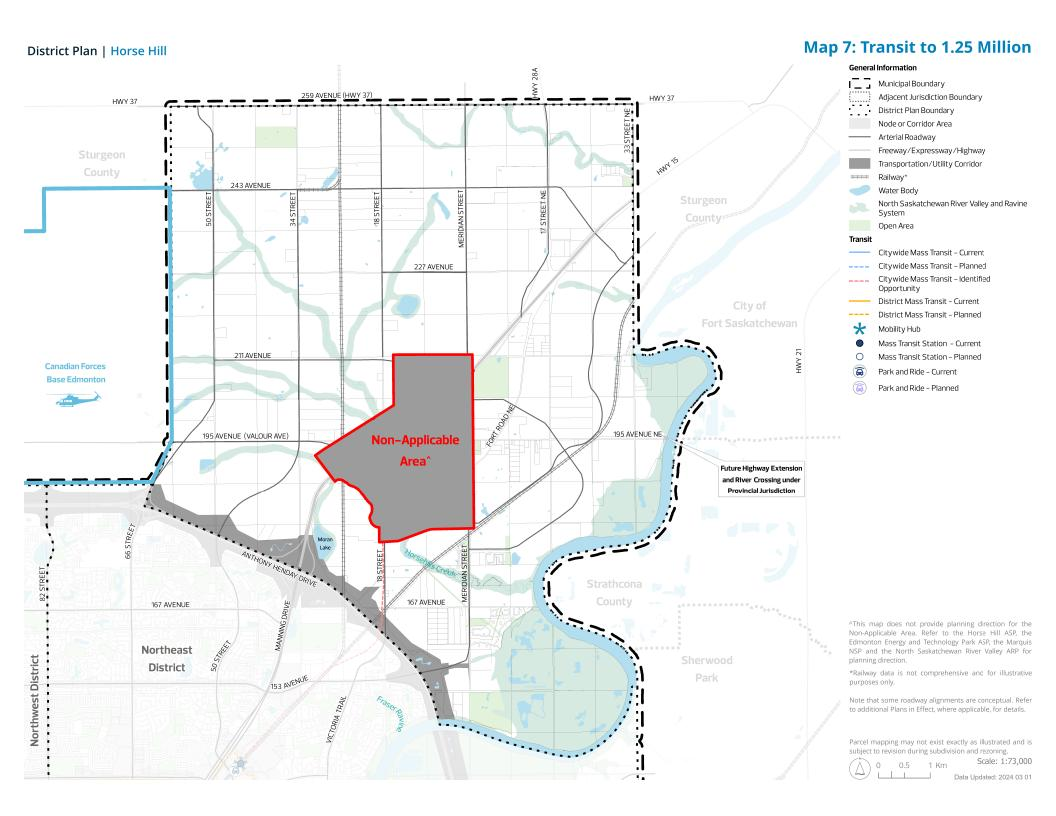
Map 6: Active Transportation to 1.25 Million

The Active Transportation to 1.25 Million map provides more detailed and geographic-specific guidance on the implementation of the Active Transportation Network from The City Plan. This map shows the regional and **District**-level cycling, walking and rolling priority locations or routes that are existing, planned or identified as an opportunity as Edmonton reaches 1.25 million people. For the complete Active Transportation Network once Edmonton reaches two million people, see The City Plan.

Map 7: Transit to 1.25 Million

The Transit to 1.25 Million map provides more detailed and geographic-specific guidance on implementing the Transit Network from The City Plan. This map shows the city-wide and **District**-level transit routes that are existing, planned or identified as an opportunity as Edmonton reaches 1.25 million people. Local Transit routes are not shown on this map. For the complete Mass Transit Network once Edmonton reaches two million people, see The City Plan.





4 Area-Specific Policy

This Area-Specific Policy section lists other geographic plans and tools, and additional or exceptional policies to consider when making planning decisions for specific areas of the District. The information in this section must be considered alongside Maps 1 to 7 in this District Plan and the **District Policy** for complete planning direction.

Policies in this section may include:

- Planning guidance that must be considered in addition to that found in the District Policy, or
- Planning guidance that is an exception to policies found in the District Policy

Reference Map 8: Area-Specific Policy Subareas and Table 2: Area-Specific Policy for additional or exceptional plans and policies to consider in this District.

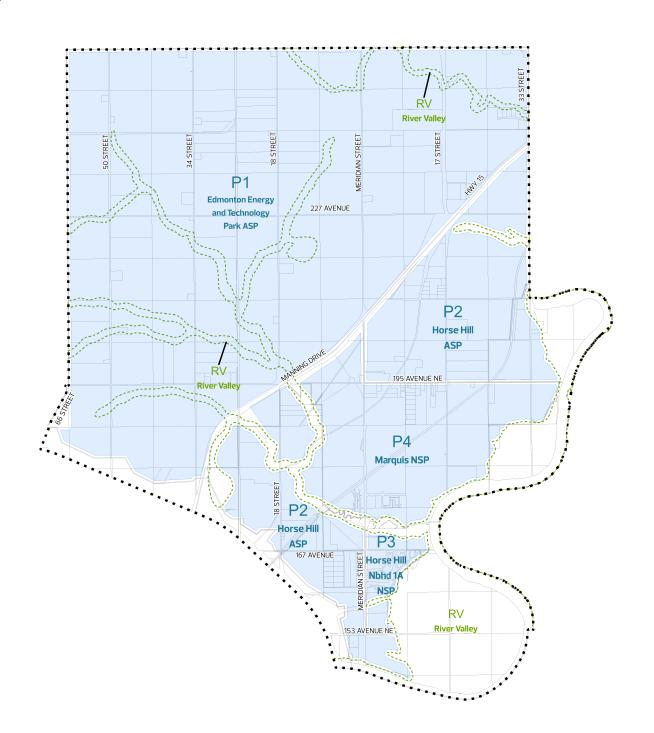
Refer to Section 1.2: Authority and Relationship to Other Plans of this District Plan for information on how Table 2: Area-Specific **Policy** shall be read with the District Policy and this District Plan.

Map 8: Area-Specific Policy Subareas

The Area-Specific Policy Subareas map identifies geographic subareas within the District where additional or exceptional policies apply. Refer to Table 2: Area-Specific Policy for the detailed policy direction that applies to a particular geographic area. Where a particular location is not located within a subarea, refer to **Maps 1 to 7** in this District Plan and the District Policy for planning guidance.

Table 2: Area-Specific Policy

The Area-Specific Policy table identifies detailed policy direction for the specific geographic areas identified on Map 8: Area-Specific Policy Subareas. In some instances, a detailed map is included with a policy to provide additional clarity. Parcel mapping may not exist exactly as illustrated and is subject to revision during subdivision and rezoning.



Parcel mapping may not exist exactly as illustrated and is subject to revision during subdivision and rezoning.

Scale: 1:73,000



Table 2: Area-Specific Policy Table

Subarea	Additional or Exceptional Policy
P1	P1 Edmonton Energy and Technology Park Area Structure Plan For further planning direction, refer to the Edmonton Energy and Technology Park Area Structure Plan.
P2	P2 Horse Hill Area Structure Plan For further planning direction, refer to the Horse Hill Area Structure Plan.
Р3	P3 Horse Hill Neighbourhood 1A Neighbourhood Structure Plan For further planning direction, refer to the Horse Hill Neighbourhood 1A Neighbourhood Structure Plan and Horse Hill Area Structure Plan.
P4	P4 Marquis Neighbourhood Structure Plan For further planning direction, refer to the Marquis Neighbourhood Structure Plan and Horse Hill Area Structure Plan.
RV	RV North Saskatchewan River Valley and Ravine System For further planning direction and strategic context, refer to the North Saskatchewan River Valley Area Redevelopment Plan and Ribbon of Green strategic plan.

Where no subareas have been identified, the <u>District Policy</u> and District Plan maps (Maps 1 to 7) shall guide planning decisions.