Wîhkwêntôwin ム・ロタ・コンム・コ (Oliver) Neighbourhood Renewal

Urban Design Analysis: Background Report

Chapter 2: Building a Project Vision and Exploring Opportunities

NOVEMBER 2024










Table of Contents

The Wîhkwêntôwin $\dot{\Delta}$ ·"9· \dot{D} Δ · \dot{D} (Oliver) Neighbourhood Renewal Vision and Guiding Principles were developed based on input received from the public and interested parties during engagement in fall 2023. They are intended to be the voice of the neighbourhood and help guide project decisions. The drafts will be finalized following input received during 2024 engagement.

Project Vision	2
Guiding Principles	3
Opportunities & Constraints Analysis	3
Map 1: Biking Opportunities	4
Map 2: Green Space & Public Space Opportunities	5
Map 3: Mobility Network Map – Scenario 1	6
Map 4: Mobility Network Map – Scenario 2	7
Map 5: Mobility Network Map – Scenario 3	8
Map 6: Mobility Network Map – Scenario 4	9
Map 7: Mobility Network Map – Scenario 5	10
Map 8: Mobility Network Map – Scenario 6	11
Map 9: Low Impact Development (LID) Map	12

Project Vision

Wîhkwêntôwin $\dot{\Delta}^{\cdot \parallel}$ 9.° $\dot{\Box}$ Δ 0 (Oliver) provides spaces and opportunities for residents and visitors to come together to meet, gather and build community. Walking/rolling and biking are prioritized and are safe and convenient for all ages and abilities. The transportation network works together to connect key places in and around the neighbourhood, making it easy for everyone to get around—whether walking/rolling, biking, or driving. Trees and greenery beautify the neighbourhood and support environmental sustainability. The neighbourhood's location, design and walkability are celebrated and make it unique in the Edmonton context.



Guiding Principles

1. Provide for both casual and commuter oriented walking, rolling and biking connections that are clean, smooth, comfortable, convenient, safe and link to key destinations within and outside of the neighbourhood for all users.

Supporting design principles:

Along with replacing all sidewalks, adding curb ramps and upgrading street lights, the Project Team will explore ways to:

- » Provide walking, rolling and biking connections to key destinations including transit stops
- » Prioritize City-owned spaces for those who walk, bike and roll
- » Improve crossing safety
- » Meet the active transportation needs of all ages, abilities and identities
- » Improve wayfinding signage
- » Design infrastructure that is usable in all seasons
- » Include comfortable seating areas along highly used walking, rolling and biking routes
- » Enhance the urban tree canopy
- » Provide safe and convenient bike parking.

2. Provide green, welcoming, vibrant and accessible parks and open spaces that are an inviting and thriving extension of living spaces where residents and their visitors feel safe to relax, gather, socialize and play year round.

Supporting design principles:

The Project Team will explore ways to:

- » Improve the visibility of users
- » Improve connections to and through public spaces
- » Enhance the urban tree canopy and naturalization
- » Create welcoming gathering areas
- » Incorporate active and passive recreation and activity areas
- » Explore opportunities to increase green space within the road right-of-way.
- **3.** Provide people driving with smooth, navigation–friendly roads that focus on taking them slowly and safely to destinations within the community rather than through it.

Supporting design principles:

Along with replacing road surfaces and upgrading street lights, the Project Team will explore ways to:

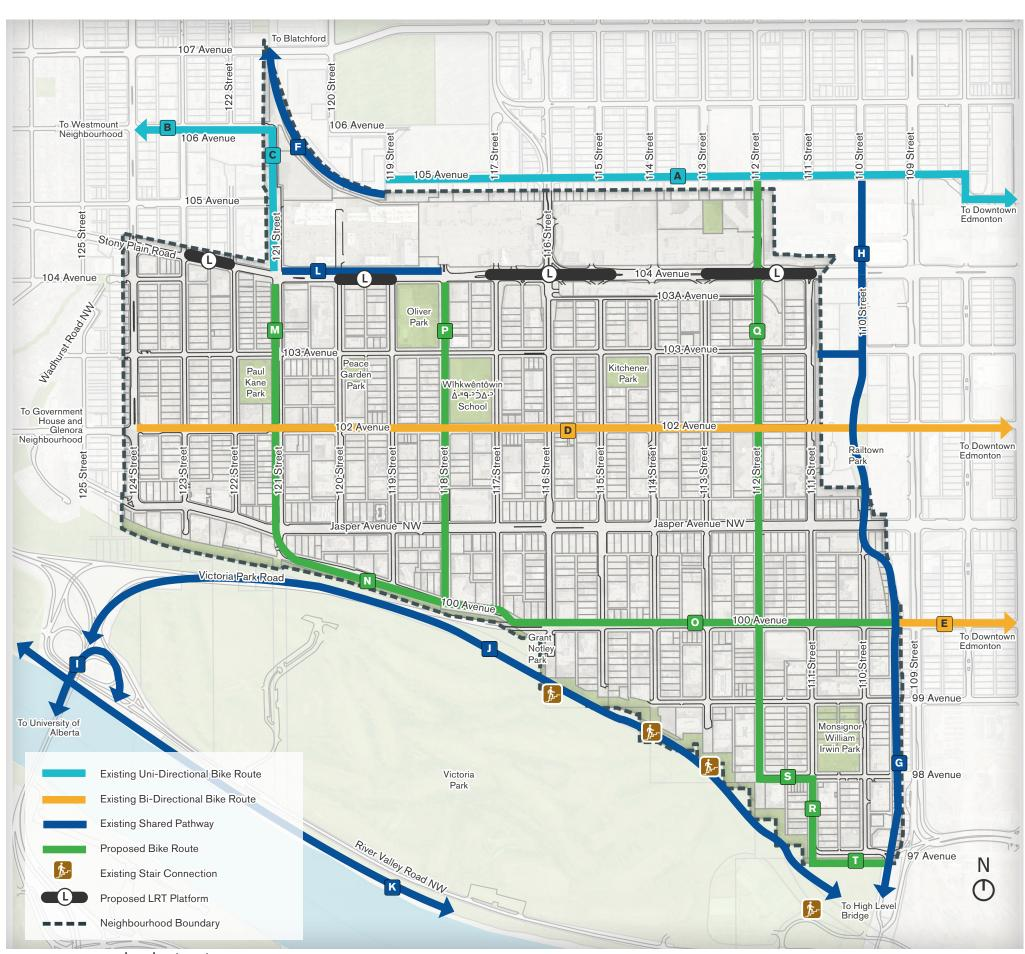
- » Enhance safety at intersections and reduce conflicts between people walking/rolling, biking and driving
- » Design roadways that encourage slow speeds and minimize shortcutting
- » Maintain driver access to destinations within and outside the neighbourhood, while preserving onstreet parking, where feasible
- » Improve wayfinding and traffic signage
- » Provide on-street public parking in priority areas.

Opportunities & Constraints Analysis

ТНЕМЕ	OPPORTUNITIES	CONSTRAINTS
Biking	» Add district and neighbourhood bike connectors through and within the neighbourhood by implementing a variety of bike facilities, which should be adequately spaced, safe and barrier-free to promote active transportation use	» Preservation of mature trees, desire for parking spaces, and maintenance of current traffic operations limit the implementation of bike infrastructure
Placemaking	 Improve park amenities to provide residents with recreational opportunities they can enjoy with their families and neighbours Expand the network of green spaces by capitalizing on opportunities to add parklets, increase park spaces and enhancing the urban tree canopy along corridors to connect open spaces Complete the missing links of the Heritage Trail to create a continuous, scenic walkway along the river's top-of-bank, connecting key civic and heritage buildings and forming a walkable cultural corridor that celebrates the neighborhood's history and civic pride 	 » Limited capital and operational funding to implement opportunities » Competing priorities with transportation and mobility needs limit the potential to add green spaces within road right-of-way » Underground utilities limit the potential addition of trees in open spaces such as boulevards » Overhead power poles run along corridors and bisect park space limiting opportunities to add amenities and plantings
Mobility	 » Balance transportation priorities throughout the neighbourhood depending on surrounding land use » Prioritize active transportation by implementing traffic calming measures in the neighbourhood, diverting or slowing traffic and addressing shortcutting » Introduce shared streets wherever possible to prioritize people walking/rolling while still permitting people who drive and bike to use the space at low volumes and speeds 	 » Limited right-of-way space requires tradeoffs to balance mobility priorities » LRT along the north neighbourhood boundary serves as a barrier, limiting accesses and opportunities to use certain traffic calming measures » Arterial roads through and around the neighbourhood are sensitive to delays and limit the type and amount of traffic calming measures that can be implemented
Low Impact Development (LID)	>> Wîhkwêntôwin Δ΄·"٩٠٠ ÖΔ٠٠ (Oliver) is a mature neighbourhood serviced by a drainage system comprised of combined storm sewers. The sewers in the neighbourhood are considered a high risk for surcharging and surface ponding during stormwater events. There are a number of areas that could benefit from LID	Mature trees, limited right-of-way space and existing utility systems may limit where LID can be built

Map 1: Bike Opportunities



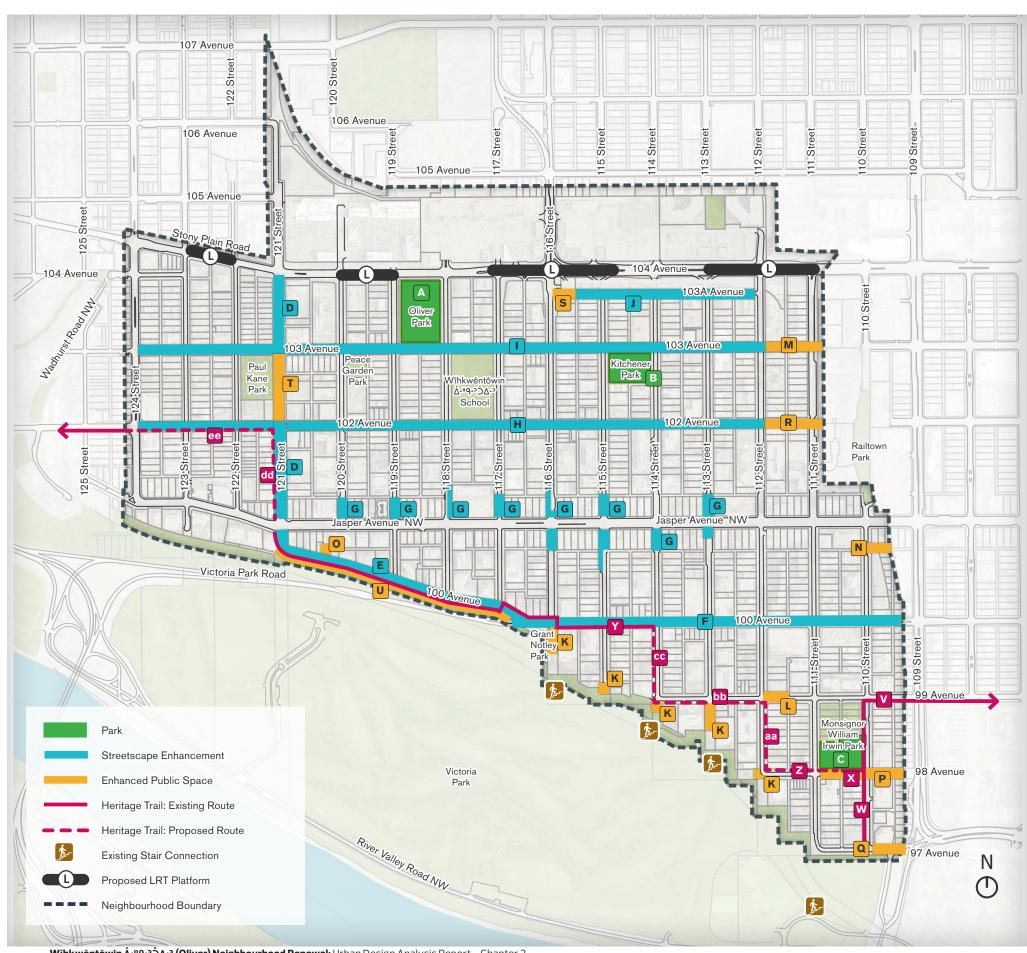


	LOCATION
	EXISTING UNI-DIRECTIONAL BIKE ROUTE
Α	105 Avenue: 119 Street connecting to Downtown Edmonton
В	106 Avenue: 124 Street to 121 Street
С	121 Street: 106 Avenue to 104 Avenue
	EXISTING BI-DIRECTIONAL BIKE ROUTE
D	102 Avenue: 124 Street connecting to Downtown Edmonton
Е	100 Avenue: 109 Street connecting to Downtown Edmonton
	EXISTING SHARED PATHWAY
F	121 Street to 119 Street
G	Railtown Park to High Level Bridge
Н	Railtown Park to MacEwan University
ı	River Valley Road NW connecting to Groat Road NW
J	Victoria Park Road connecting to Groat Road NW and High Level Bridge
К	River Valley Road NW connecting to Groat Road NW
L	104 Avenue: 121 Street to 118 Street (LRT Scope)
	PROPOSED BIKE ROUTE
М	121 Street: 104 Avenue to Jasper Avenue
N	100 Avenue: 121 Street to 117 Street
0	100 Avenue: 117 Street to 109 Street
Р	118 Street: 104 Avenue to 100 Avenue
a	112 Street: 105 Avenue to 98 Avenue
R	111 Street: 98 Avenue to 97 Avenue
S	98 Avenue: 112 Street to 111 Street
Т	97 Avenue: 111 Street to 109 Street

Map 2: Placemaking Opportunities







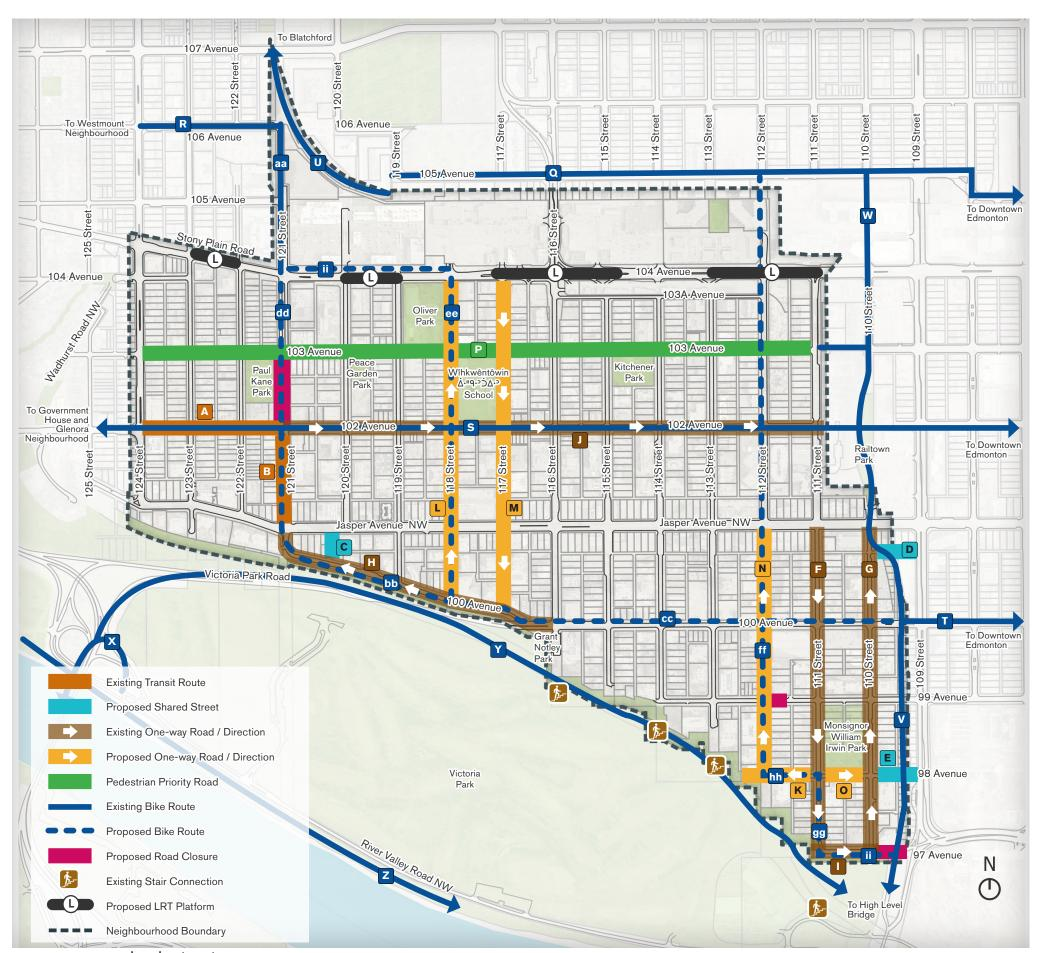
	LOCATION
	PARKS
A	Oliver Park
В	Kitchener Park
С	Monsignor William Irwin Park
	STREETSCAPE ENHANCEMENTS
D	121 Street: 104 Avenue to 103 Avenue and 102 Avenue to Jasper Avenue
Е	100 Avenue: 121 Street to 116 Street
F	100 Avenue: 116 Street to 109 Street
G	Jasper Avenue Corners: 120, 119, 118, 117, 116, 115, 114, 113 Streets
Н	102 Avenue: 124 Street to 112 Street
ı	103 Avenue: 124 Street to 112 Street
J	103A Avenue: Alley to 112 Street
	ENHANCED PUBLIC SPACES
K	River Valley Nodes: 116, 115, 114, 113, 112 Streets
L	99 Avenue: East of 112 Street
М	103 Avenue: 112 Street to Railtown Park
N	110 Street to Railtown Park
0	100 Avenue to Jasper Avenue
Р	98 Avenue: 111 Street to Railtown Park
α	97 Avenue: 110 Street to 109 Street
R	102 Avenue: 112 Street to Railtown Park
S	103A Avenue: East of 116 Street
Т	121 Street Linear Park: 103 Avenue to 102 Avenue
U	Victoria Promenade
	HERITAGE TRAIL: EXISTING ROUTES
V	99 Avenue: 110 Street to 109 Street
W	110 Street: 99 Avenue to 97 Avenue
Χ	98 Avenue: 110 Street to Alley
Υ	100 Avenue: 121 Street to 114 Street
	HERITAGE TRAIL: PROPOSED ROUTES
Z	98 Avenue: 112 Street to Alley
aa	112 Street: 99 Avenue to 98 Avenue
bb	99 Avenue: 114 Street to 112 Street
СС	114 Street: 100 Avenue to 99 Avenue
dd	121 Street: 102 Avenue to Jasper Avenue
ee	102 Avenue: 124 Street to 121 Street

Map 3: Mobility Network Map - Scenario 1









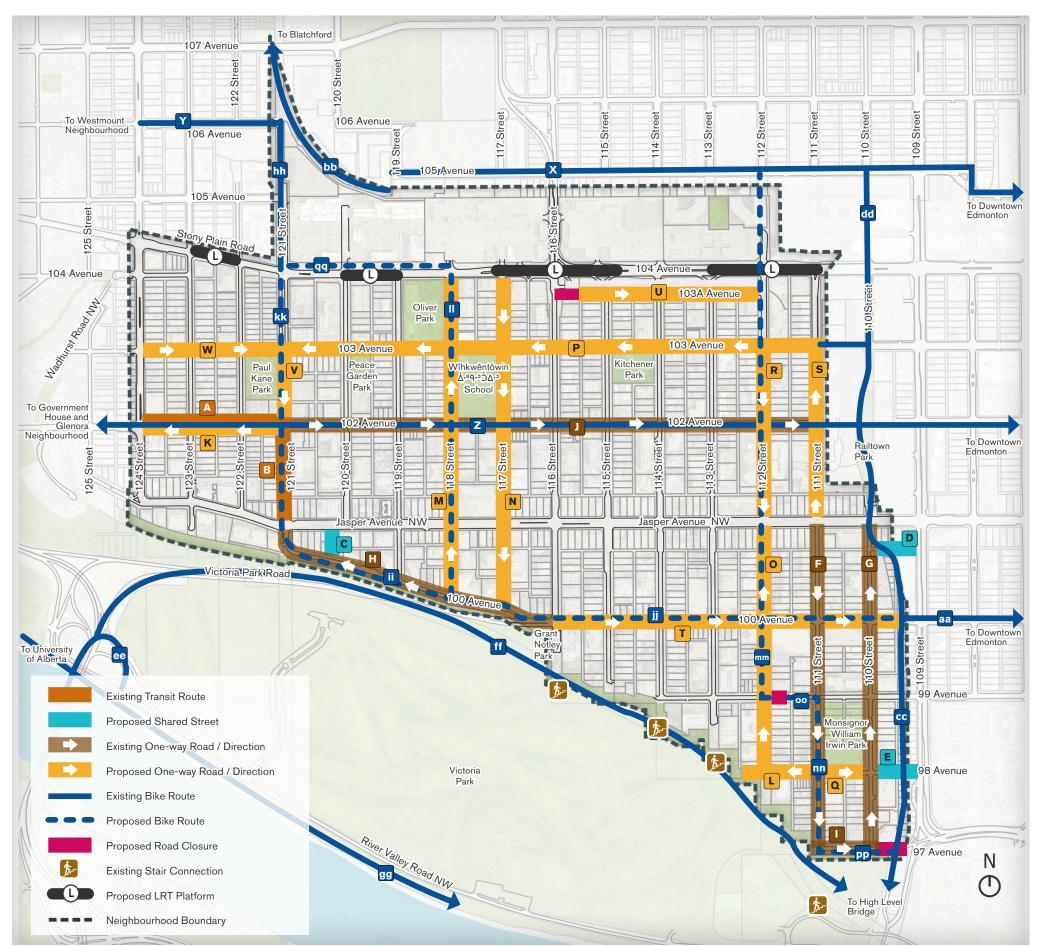
	LOCATION
	LOCATION
	EXISTING TRANSIT ROUTE
Α	102 Avenue: 124 Street to 121 Street
В	121 Street: 102 Avenue to Jasper Avenue
	PROPOSED SHARED STREET
С	100 Avenue to Jasper Avenue
D	110 Street to Railtown Park
Ε	98 Avenue: 110 Street to Railtown Park
	EXISTING ONE-WAY ROAD
F	111 Street: Jasper Avenue to 97 Avenue
G	110 Street: Jasper Avenue to 97 Avenue
Н	100 Avenue: 121 Street to 116 Street
I	97 Avenue: 111 Street to 110 Street
J	102 Avenue: 121 Street to 111 Street
	PROPOSED ONE-WAY ROAD
K	98 Avenue: 112 Street to 111 Street
L	118 Street: 104 Avenue to 100 Avenue
М	117 Street: 104 Avenue to 100 Avenue
N	112 Street: Jasper Avenue to 98 Avenue
0	98 Avenue: 111 Street to 110 Street
	PEDESTRIAN PRIORITY ROAD
Р	103 Avenue: 124 Street to 111 Street
	EXISTING BIKE ROUTE
Q	EXISTING BIKE ROUTE 105 Avenue: 119 Street connecting to Downtown Edmonton
Q R	
	105 Avenue: 119 Street connecting to Downtown Edmonton
R	105 Avenue: 119 Street connecting to Downtown Edmonton 106 Avenue: 124 Street to 121 Street
R S	105 Avenue: 119 Street connecting to Downtown Edmonton 106 Avenue: 124 Street to 121 Street 102 Avenue: 124 Street to 111 Street
R S T	105 Avenue: 119 Street connecting to Downtown Edmonton 106 Avenue: 124 Street to 121 Street 102 Avenue: 124 Street to 111 Street 100 Avenue: 109 Street connecting to Downtown Edmonton
R S T U	105 Avenue: 119 Street connecting to Downtown Edmonton 106 Avenue: 124 Street to 121 Street 102 Avenue: 124 Street to 111 Street 100 Avenue: 109 Street connecting to Downtown Edmonton 121 Street to 119 Street
R S T U	105 Avenue: 119 Street connecting to Downtown Edmonton 106 Avenue: 124 Street to 121 Street 102 Avenue: 124 Street to 111 Street 100 Avenue: 109 Street connecting to Downtown Edmonton 121 Street to 119 Street Railtown Park to High Level Bridge
R S T U V	105 Avenue: 119 Street connecting to Downtown Edmonton 106 Avenue: 124 Street to 121 Street 102 Avenue: 124 Street to 111 Street 100 Avenue: 109 Street connecting to Downtown Edmonton 121 Street to 119 Street Railtown Park to High Level Bridge Railtown Park to MacEwan Univeristy
R S T U V	105 Avenue: 119 Street connecting to Downtown Edmonton 106 Avenue: 124 Street to 121 Street 102 Avenue: 124 Street to 111 Street 100 Avenue: 109 Street connecting to Downtown Edmonton 121 Street to 119 Street Railtown Park to High Level Bridge Railtown Park to MacEwan Univeristy River Valley Road NW connecting to Groat Road NW
R S T U V W X Y	105 Avenue: 119 Street connecting to Downtown Edmonton 106 Avenue: 124 Street to 121 Street 102 Avenue: 124 Street to 111 Street 100 Avenue: 109 Street connecting to Downtown Edmonton 121 Street to 119 Street Railtown Park to High Level Bridge Railtown Park to MacEwan Univeristy River Valley Road NW connecting to Groat Road NW Victoria Park Road connecting to Groat Road NW and High Level Bridge
R S T U V W X Y Z	105 Avenue: 119 Street connecting to Downtown Edmonton 106 Avenue: 124 Street to 121 Street 102 Avenue: 124 Street to 111 Street 100 Avenue: 109 Street connecting to Downtown Edmonton 121 Street to 119 Street Railtown Park to High Level Bridge Railtown Park to MacEwan Univeristy River Valley Road NW connecting to Groat Road NW Victoria Park Road connecting to Groat Road NW and High Level Bridge River Valley Road NW connecting to Groat Road NW
R S T U V W X Y Z	105 Avenue: 119 Street connecting to Downtown Edmonton 106 Avenue: 124 Street to 121 Street 102 Avenue: 124 Street to 111 Street 100 Avenue: 109 Street connecting to Downtown Edmonton 121 Street to 119 Street Railtown Park to High Level Bridge Railtown Park to MacEwan Univeristy River Valley Road NW connecting to Groat Road NW Victoria Park Road connecting to Groat Road NW and High Level Bridge River Valley Road NW connecting to Groat Road NW 121 Street: 106 Avenue to 104 Avenue
R S T U V W X Y Z aa	105 Avenue: 119 Street connecting to Downtown Edmonton 106 Avenue: 124 Street to 121 Street 102 Avenue: 124 Street to 111 Street 100 Avenue: 109 Street connecting to Downtown Edmonton 121 Street to 119 Street Railtown Park to High Level Bridge Railtown Park to MacEwan Univeristy River Valley Road NW connecting to Groat Road NW Victoria Park Road connecting to Groat Road NW and High Level Bridge River Valley Road NW connecting to Groat Road NW 121 Street: 106 Avenue to 104 Avenue PROPOSED BIKE ROUTE
R S T U V W X Y Z aaa	105 Avenue: 119 Street connecting to Downtown Edmonton 106 Avenue: 124 Street to 121 Street 102 Avenue: 124 Street to 111 Street 100 Avenue: 109 Street connecting to Downtown Edmonton 121 Street to 119 Street Railtown Park to High Level Bridge Railtown Park to MacEwan Univeristy River Valley Road NW connecting to Groat Road NW Victoria Park Road connecting to Groat Road NW and High Level Bridge River Valley Road NW connecting to Groat Road NW 121 Street: 106 Avenue to 104 Avenue PROPOSED BIKE ROUTE 100 Avenue: 121 Street to 117 Street
R S T U V W X Y Z aa bb	105 Avenue: 119 Street connecting to Downtown Edmonton 106 Avenue: 124 Street to 121 Street 102 Avenue: 124 Street to 111 Street 100 Avenue: 109 Street connecting to Downtown Edmonton 121 Street to 119 Street Railtown Park to High Level Bridge Railtown Park to MacEwan Univeristy River Valley Road NW connecting to Groat Road NW Victoria Park Road connecting to Groat Road NW and High Level Bridge River Valley Road NW connecting to Groat Road NW 121 Street: 106 Avenue to 104 Avenue PROPOSED BIKE ROUTE 100 Avenue: 121 Street to 117 Street 100 Avenue: 117 Street to 109 Street
R S T U V W X Y Z aaa bbb ccc dd	105 Avenue: 119 Street connecting to Downtown Edmonton 106 Avenue: 124 Street to 121 Street 102 Avenue: 124 Street to 111 Street 100 Avenue: 109 Street connecting to Downtown Edmonton 121 Street to 119 Street Railtown Park to High Level Bridge Railtown Park to MacEwan Univeristy River Valley Road NW connecting to Groat Road NW Victoria Park Road connecting to Groat Road NW and High Level Bridge River Valley Road NW connecting to Groat Road NW 121 Street: 106 Avenue to 104 Avenue PROPOSED BIKE ROUTE 100 Avenue: 121 Street to 117 Street 100 Avenue: 117 Street to 109 Street 121 Street: 104 Avenue to Jasper Avenue
R S T U V W X Y Z aa bb cc dd ee	105 Avenue: 119 Street connecting to Downtown Edmonton 106 Avenue: 124 Street to 121 Street 102 Avenue: 124 Street to 111 Street 100 Avenue: 109 Street connecting to Downtown Edmonton 121 Street to 119 Street Railtown Park to High Level Bridge Railtown Park to MacEwan Univeristy River Valley Road NW connecting to Groat Road NW Victoria Park Road connecting to Groat Road NW and High Level Bridge River Valley Road NW connecting to Groat Road NW 121 Street: 106 Avenue to 104 Avenue PROPOSED BIKE ROUTE 100 Avenue: 121 Street to 117 Street 100 Avenue: 117 Street to 109 Street 121 Street: 104 Avenue to Jasper Avenue
R S T U V W X Y Z aaa bbb ccc dd eee	105 Avenue: 119 Street connecting to Downtown Edmonton 106 Avenue: 124 Street to 121 Street 102 Avenue: 124 Street to 111 Street 100 Avenue: 109 Street connecting to Downtown Edmonton 121 Street to 119 Street Railtown Park to High Level Bridge Railtown Park to MacEwan Univeristy River Valley Road NW connecting to Groat Road NW Victoria Park Road connecting to Groat Road NW and High Level Bridge River Valley Road NW connecting to Groat Road NW 121 Street: 106 Avenue to 104 Avenue PROPOSED BIKE ROUTE 100 Avenue: 121 Street to 117 Street 100 Avenue: 117 Street to 109 Street 121 Street: 104 Avenue to Jasper Avenue 118 Street: 104 Avenue to 98 Avenue
R S T U V W X Y Z aa bb cc dd ee ff gg	105 Avenue: 119 Street connecting to Downtown Edmonton 106 Avenue: 124 Street to 121 Street 102 Avenue: 124 Street to 111 Street 100 Avenue: 109 Street connecting to Downtown Edmonton 121 Street to 119 Street Railtown Park to High Level Bridge Railtown Park to MacEwan Univeristy River Valley Road NW connecting to Groat Road NW Victoria Park Road connecting to Groat Road NW and High Level Bridge River Valley Road NW connecting to Groat Road NW 121 Street: 106 Avenue to 104 Avenue PROPOSED BIKE ROUTE 100 Avenue: 121 Street to 117 Street 100 Avenue: 117 Street to 109 Street 121 Street: 104 Avenue to Jasper Avenue 118 Street: 104 Avenue to 98 Avenue 111 Street: 98 Avenue to 97 Avenue
R S T U V W X Y Z aaa bb cc dd eee ff gg hh	105 Avenue: 119 Street connecting to Downtown Edmonton 106 Avenue: 124 Street to 121 Street 102 Avenue: 124 Street to 111 Street 100 Avenue: 109 Street connecting to Downtown Edmonton 121 Street to 119 Street Railtown Park to High Level Bridge Railtown Park to MacEwan Univeristy River Valley Road NW connecting to Groat Road NW Victoria Park Road connecting to Groat Road NW and High Level Bridge River Valley Road NW connecting to Groat Road NW 121 Street: 106 Avenue to 104 Avenue PROPOSED BIKE ROUTE 100 Avenue: 121 Street to 117 Street 100 Avenue: 117 Street to 109 Street 121 Street: 104 Avenue to Jasper Avenue 118 Street: 104 Avenue to 98 Avenue 111 Street: 98 Avenue to 97 Avenue 98 Avenue: 112 Street to 111 Street











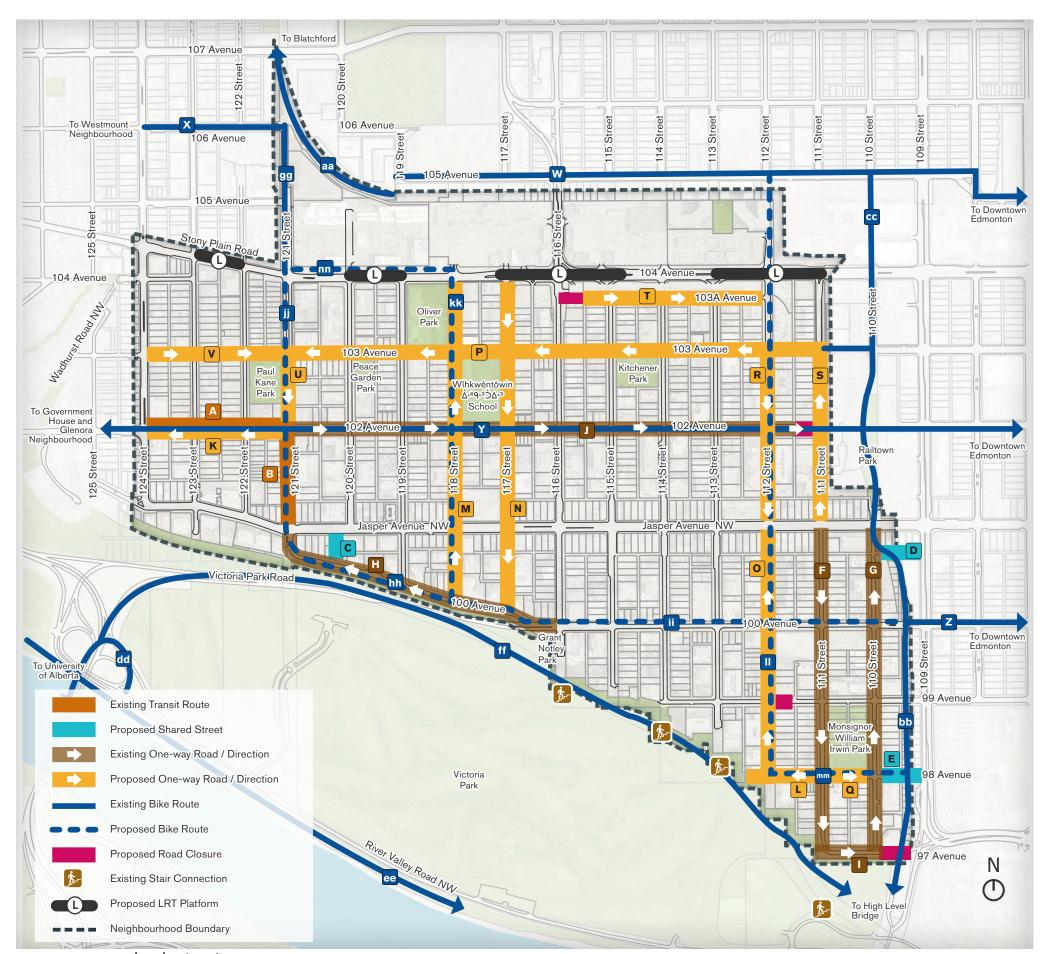
EXISTING TRANSIT ROUTE A 102 Avenue: 124 Street to 121 Street B 121 Street: 102 Avenue to Jasper Avenue PROPOSED SHARED STREET C 100 Avenue to Jasper Avenue D 110 Street to Railtown Park E 98 Avenue: 110 Street to Railtown Park EXISTING ONE-WAY ROAD F 111 Street: Jasper Avenue to 97 Avenue G 110 Street: Jasper Avenue to 97 Avenue G 110 Street: Jasper Avenue to 97 Avenue H 100 Avenue: 121 Street to 116 Street J 97 Avenue: 121 Street to 111 Street PROPOSED ONE-WAY ROAD K 102 Avenue: 124 Street to 115 Street J 98 Avenue: 124 Street to 121 Street U 98 Avenue: 124 Street to 111 Street M 118 Street: 104 Avenue to 100 Avenue N 117 Street: 104 Avenue to 100 Avenue N 117 Street: 104 Avenue to 100 Avenue N 117 Street: 103 Avenue: 121 Street to 111 Street R 112 Street: 103 Avenue to Jasper Avenue S 111 Street: 103 Avenue to Jasper Avenue S 111 Street: 103 Avenue to Jasper Avenue T 100 Avenue: 116 Street to 112 Street U 103A Avenue: 116 Street to 112 Street V 121 Street: 103 Avenue to Jasper Avenue T 100 Avenue: 116 Street to 112 Street EXISTING BIKE ROUTE X 105 Avenue: 124 Street to 121 Street EXISTING BIKE ROUTE X 105 Avenue: 129 Street connecting to Downtown Edmonton D 121 Street: 1019 Street connecting to Downtown Edmonton D 121 Street: 1019 Street connecting to Downtown Edmonton D 121 Street: 1019 Street connecting to Groat Road NW H 104 Avenue: 129 Street connecting to Groat Road NW H 105 Avenue: 121 Street to 117 Street EXISTING BIKE ROUTE E Avenue: 124 Street to 117 Street EXISTING BIKE ROUTE I 102 Avenue: 124 Street to 111 Street B 103 Avenue: 124 Street to 111 Street B 104 Avenue: 125 Street to 111 Street EXISTING BIKE ROUTE I 105 Avenue: 126 Street to 111 Street EXISTING BIKE ROUTE I 105 Avenue: 127 Street to 111 Street EXISTING BIKE ROUTE I 107 Avenue: 128 Street to 111 Street EXISTING BIKE ROUTE I 108 Avenue: 129 Street connecting to Groat Road NW I 115 Street: 106 Avenue to 104 Avenue PROPOSED BIKE ROUTE II 100 Avenue: 117 Street to 109 Street II 118 Stree		LOCATION
A 102 Avenue: 124 Street to 121 Street B 121 Street: 102 Avenue to Jasper Avenue PROPOSED SHARED STREET C 100 Avenue to Jasper Avenue D 110 Street to Railtown Park E 98 Avenue: 110 Street to Railtown Park EXISTING ONE-WAY ROAD F 111 Street: Jasper Avenue to 97 Avenue G 110 Street: Jasper Avenue to 97 Avenue H 100 Avenue: 121 Street to 116 Street J 102 Avenue: 121 Street to 111 Street PROPOSED ONE-WAY ROAD K 102 Avenue: 121 Street to 111 Street PROPOSED ONE-WAY ROAD K 102 Avenue: 124 Street to 121 Street L 98 Avenue: 124 Street to 121 Street L 98 Avenue: 112 Street to 111 Street M 118 Street: 104 Avenue to 100 Avenue N 117 Street: 104 Avenue to 100 Avenue N 117 Street: Jasper Avenue to 98 Avenue P 103 Avenue: 121 Street to 111 Street R 112 Street: 103 Avenue: 109 Street R 112 Street: 103 Avenue to Jasper Avenue S 111 Street: 103 Avenue to Jasper Avenue S 111 Street: 103 Avenue to Jasper Avenue T 100 Avenue: 116 Street to 112 Street U 103A Avenue: 116 Street to 112 Street U 103A Avenue: 116 Street to 112 Street V 121 Street: 303 Avenue to 124 Avenue U 103 Avenue: 116 Street to 112 Street EXISTING BIKE ROUTE EXISTING BIKE ROUTE X 105 Avenue: 124 Street to 121 Street EXISTING BIKE ROUTE EXISTING BIKE ROUTE X 105 Avenue: 124 Street to 121 Street EXISTING BIKE ROUTE X 105 Avenue: 124 Street to 111 Street Avenue: 124 Street to 112 Street EXISTING BIKE ROUTE EXISTING BIKE ROUTE I 102 Avenue: 124 Street to 111 Street I 103 Avenue: 124 Street to 111 Street I 104 Avenue: 124 Street to 111 Street I 125 Street: 1019 Street I 126 Street: 1019 Street I 127 Street: 106 Avenue to 107 Avenue I 128 Street: 106 Avenue to 108 Avenue I 129 Street: 107 Avenue to 108 Avenue I 118 Street: 108 Avenue to 109 Avenue I 118 Street: 109 Avenue to 109 Avenue I 118 Street: 109 Avenue to 109 Avenue I 118 Street:		
B 121 Street: 102 Avenue to Jasper Avenue PROPOSED SHARED STREET C 100 Avenue to Jasper Avenue D 110 Street to Railtown Park E 98 Avenue: 110 Street to Railtown Park EXISTING ONE-WAY ROAD F 111 Street: Jasper Avenue to 97 Avenue G 110 Avenue: 121 Street to 116 Street 1 97 Avenue: 111 Street to 110 Street J 102 Avenue: 121 Street to 111 Street PROPOSED ONE-WAY ROAD K 102 Avenue: 124 Street to 111 Street PROPOSED ONE-WAY ROAD K 102 Avenue: 124 Street to 111 Street PROPOSED ONE-WAY ROAD K 102 Avenue: 124 Street to 111 Street J 18 Street: 104 Avenue to 100 Avenue N 117 Street: 104 Avenue to 100 Avenue N 117 Street: 104 Avenue to 100 Avenue N 117 Street: 104 Avenue to 100 Avenue O 112 Street: Jasper Avenue to 98 Avenue P 103 Avenue: 121 Street to 111 Street G 98 Avenue: 113 Street to 110 Street R 112 Street: 103 Avenue to Jasper Avenue S 111 Street: 103 Avenue to Jasper Avenue 1 100 Avenue: 116 Street to 109 Street U 103A Avenue: 116 Street to 112 Street V 121 Street: 103 Avenue to 102 Avenue W 103 Avenue: 124 Street to 121 Street EXISTING BIKE ROUTE X 105 Avenue: 124 Street to 121 Street EXISTING BIKE ROUTE X 105 Avenue: 124 Street to 121 Street EXISTING BIKE ROUTE X 105 Avenue: 124 Street to 111 Street D 100 Avenue: 124 Street to 111 Street EXISTING BIKE ROUTE X 105 Avenue: 129 Street connecting to Downtown Edmonton D 121 Street to 119 Street C Railtown Park to High Level Bridge Railtown Park to High Level Bridge Railtown Park Road connecting to Groat Road NW Hiver Valley Road NW connecting to Groat Road NW Hiver Valley Road NW connecting to Groat Road NW Hiver Valley Road NW connecting to Groat Road NW Hiver Valley Road NW connecting to Groat Road NW Hiver Valley Road NW connecting to Groat Road NW Hiver Valley Road NW connecting to Groat Road NW Hiver Valley Road NW connecting to Groat Road NW Hiver Valley Road NW connecting to Groat Road NW Hiver Valley Road NW connecting to Groat Road NW Hiver Valley Road NW connecting to Groat Road NW Hiver Valley Road NW co		
PROPOSED SHARED STREET C		
C 100 Avenue: 10 Jasper Avenue D 110 Street to Railtown Park E 98 Avenue: 110 Street to Railtown Park EXISTING ONE-WAY ROAD F 111 Street: Jasper Avenue to 97 Avenue G 110 Street: Jasper Avenue to 97 Avenue H 100 Avenue: 121 Street to 116 Street J 97 Avenue: 111 Street to 110 Street J 102 Avenue: 121 Street to 111 Street PROPOSED ONE-WAY ROAD K 102 Avenue: 122 Street to 111 Street PROPOSED ONE-WAY ROAD K 102 Avenue: 112 Street to 111 Street 98 Avenue: 112 Street to 111 Street 118 Street: 104 Avenue to 100 Avenue N 117 Street: 104 Avenue to 100 Avenue N 117 Street: 104 Avenue to 100 Avenue O 112 Street: Jasper Avenue to 98 Avenue P 103 Avenue: 121 Street to 111 Street R 112 Street: 103 Avenue to Jasper Avenue S 111 Street: 103 Avenue to Jasper Avenue T 100 Avenue: 116 Street to 112 Street U 103A Avenue: 116 Street to 112 Street U 103A Avenue: 116 Street to 112 Street U 103 Avenue: 124 Street to 121 Street EXISTING BIKE ROUTE X 105 Avenue: 119 Street connecting to Downtown Edmonton Y 106 Avenue: 124 Street to 111 Street 2 102 Avenue: 119 Street connecting to Downtown Edmonton Y 106 Avenue: 109 Street connecting to Downtown Edmonton U 101 Street: 101 Street to 111 Street R 2 112 Street to 111 Street EXISTING BIKE ROUTE X 105 Avenue: 119 Street connecting to Downtown Edmonton Y 106 Avenue: 124 Street to 111 Street R 2 102 Avenue: 109 Street connecting to Downtown Edmonton Y 106 Avenue: 119 Street connecting to Groat Road NW H 121 Street: 101 Street R 2 Railtown Park to MacEwan Univeristy R 3 Ridtown Park to Avenue to 104 Avenue PROPOSED BIKE ROUTE II 100 Avenue: 121 Street to 112 Street II 100 Avenue: 121 Street to 112 Street II 101 Avenue: 121 Street to 113 Street II 101 Avenue: 121 Street to 114 Avenue PROPOSED BIKE ROUTE II 101 Avenue: 121 Street to 115 Street II 101 Avenue: 121 Street to 117 Street II 101 Avenue: 121 Street to 117 Street II 101 Avenue: 121 Street to 111 Street II 101 Avenue:	В	'
D 110 Street to Railtown Park E 98 Avenue: 110 Street to Railtown Park EXISTING ONE-WAY ROAD F 111 Street: Jasper Avenue to 97 Avenue G 110 Street: Jasper Avenue to 97 Avenue H 100 Avenue: 121 Street to 116 Street J 97 Avenue: 111 Street to 110 Street J 102 Avenue: 121 Street to 111 Street PROPOSED ONE-WAY ROAD K 102 Avenue: 124 Street to 111 Street U 98 Avenue: 112 Street to 111 Street U 18 Street: 104 Avenue to 100 Avenue N 117 Street: 104 Avenue to 100 Avenue O 112 Street: 104 Avenue to 100 Avenue O 112 Street: 13sper Avenue to 98 Avenue P 103 Avenue: 121 Street to 111 Street R 112 Street: 103 Avenue to 110 Street R 112 Street: 103 Avenue to Jasper Avenue S 111 Street: 103 Avenue to Jasper Avenue T 100 Avenue: 116 Street to 112 Street U 103A Avenue: 116 Street to 112 Street U 103A Avenue: 124 Street to 112 Street EXISTING BIKE ROUTE X 105 Avenue: 119 Street to 121 Street EXISTING BIKE ROUTE X 105 Avenue: 124 Street to 121 Street D 104 Avenue: 119 Street connecting to Downtown Edmonton Y 106 Avenue: 124 Street to 121 Street EXISTING BIKE ROUTE X 105 Avenue: 109 Street connecting to Downtown Edmonton Y 106 Avenue: 109 Street connecting to Downtown Edmonton D 121 Street to 119 Street R Railtown Park to High Level Bridge R Railtown Park to High Level Bridge R Railtown Park to MacEwan Univeristy R Railtown Park to AwacEwan Univeristy R River Valley Road NW connecting to Groat Road NW F Victoria Park Road connecting to Groat Road NW and High Level Bridge R River Valley Road NW connecting to Groat Road NW H 121 Street: 106 Avenue to 104 Avenue PROPOSED BIKE ROUTE ii 100 Avenue: 121 Street to 117 Street ii 100 Avenue: 121 Street to 119 Street ii 100 Avenue: 121 Street to 119 Street iii 100 Avenue: 121 Street to 117 Street iii 100 Avenue: 121 Street to 117 Street iii 100 Avenue: 121 Street to 111 Street iii 100 Avenue: 121 Street to 111 Street iii 118 S	_	
E 98 Avenue: 110 Street to Railtown Park EXISTING ONE-WAY ROAD F 111 Street: Jasper Avenue to 97 Avenue G 110 Street: Jasper Avenue to 97 Avenue H 100 Avenue: 121 Street to 116 Street J 97 Avenue: 111 Street to 110 Street J 102 Avenue: 121 Street to 111 Street PROPOSED ONE-WAY ROAD K 102 Avenue: 124 Street to 121 Street L 98 Avenue: 122 Street to 121 Street M 118 Street: 104 Avenue to 100 Avenue N 117 Street: 104 Avenue to 100 Avenue O 112 Street: Josper Avenue to 98 Avenue P 103 Avenue: 121 Street to 111 Street R 112 Street: Josper Avenue to 98 Avenue S 111 Street: 103 Avenue to Jasper Avenue S 111 Street: 103 Avenue to Jasper Avenue T 100 Avenue: 116 Street to 112 Street U 103A Avenue: 116 Street to 112 Street U 103A Avenue: 118 Street to 112 Street U 103A Avenue: 124 Street to 121 Street EXISTING BIKE ROUTE X 105 Avenue: 124 Street to 121 Street Z 102 Avenue: 124 Street to 111 Street aa 100 Avenue: 124 Street to 111 Street C Railtown Park to High Level Bridge d Railtown Park to MacEwan Univeristy ee River Valley Road NW connecting to Groat Road NW ff Victoria Park Road connecting to Groat Road NW hth 121 Street: 106 Avenue to 104 Avenue PROPOSED BIKE ROUTE ii 100 Avenue: 121 Street to 117 Street iii 100 Avenue: 121 Street to 117 Street iii 100 Avenue: 121 Street to 109 Street kk 121 Street: 106 Avenue to 104 Avenue PROPOSED BIKE ROUTE iii 100 Avenue: 121 Street to 117 Street iii 100 Avenue: 121 Street to 117 Street iii 100 Avenue: 121 Street to 109 Street kk 121 Street: 106 Avenue to 107 Avenue PROPOSED BIKE ROUTE iii 100 Avenue: 117 Street to 109 Street kk 121 Street: 104 Avenue to Jasper Avenue III Street: 105 Avenue to 97 Avenue 118 Street: 105 Avenue to 99 Avenue 119 Street: 105 Avenue to 109 Avenue 110 Street: 105 Avenue to 109 Avenue 111 Street: 105 Avenue to 99 Avenue 111 Street: 105 Avenue to 109 Avenue 112 Street: 105 Avenue to 99 Avenue 113 Street: 105 Avenue to 109 Avenue 114 Street: 105 Avenue to 109 Avenue 115 Street: 105 Avenue to 109 Avenue	-	·
EXISTING ONE-WAY ROAD F 111 Street: Jasper Avenue to 97 Avenue G 110 Street: Jasper Avenue to 97 Avenue H 100 Avenue: 121 Street to 116 Street J 97 Avenue: 111 Street to 110 Street J 102 Avenue: 121 Street to 111 Street PROPOSED ONE-WAY ROAD K 102 Avenue: 122 Street to 121 Street L 98 Avenue: 122 Street to 121 Street M 118 Street: 104 Avenue to 100 Avenue N 117 Street: 104 Avenue to 100 Avenue O 112 Street: Jasper Avenue to 98 Avenue P 103 Avenue: 121 Street to 111 Street R 112 Street: 103 Avenue to Jasper Avenue S 111 Street: 103 Avenue to Jasper Avenue T 100 Avenue: 116 Street to 112 Street U 103A Avenue: 116 Street to 112 Street U 103A Avenue: 116 Street to 112 Street EXISTING BIKE ROUTE X 105 Avenue: 124 Street to 121 Street Z 102 Avenue: 124 Street to 121 Street R 100 Avenue: 119 Street to 111 Street EXISTING BIKE ROUTE X 105 Avenue: 124 Street to 111 Street Avenue: 124 Street to 111 Street R 112 Street: 103 Avenue to Jasper Avenue R 103 Avenue: 119 Street connecting to Downtown Edmonton D 121 Street: 103 Avenue for 111 Street EXISTING BIKE ROUTE X 105 Avenue: 124 Street to 112 Street R 100 Avenue: 124 Street to 111 Street R 100 Avenue: 124 Street to 111 Street R 112 Street to 119 Street R 103 Avenue: 124 Street to 111 Street R 104 Avenue: 124 Street to 111 Street R 105 Avenue: 125 Street to 111 Street R 105 Avenue: 126 Street to 111 Street R 106 Avenue: 127 Street to 111 Street R 107 Avenue: 112 Street to 111 Street R 108 Avenue: 112 Street to 111 Street R 109 Avenue: 112 Street to 111 Street R 100 Avenue:	_	
F 111 Street: Jasper Avenue to 97 Avenue G 110 Street: Jasper Avenue to 97 Avenue H 100 Avenue: 121 Street to 116 Street J 97 Avenue: 111 Street to 110 Street J 102 Avenue: 121 Street to 111 Street PROPOSED ONE-WAY ROAD K 102 Avenue: 124 Street to 121 Street L 98 Avenue: 122 Street to 121 Street L 98 Avenue: 112 Street to 111 Street M 118 Street: 104 Avenue to 100 Avenue N 117 Street: 104 Avenue to 100 Avenue O 112 Street: Jasper Avenue to 98 Avenue P 103 Avenue: 121 Street to 111 Street G 98 Avenue: 111 Street to 111 Street G 98 Avenue: 111 Street to 110 Street R 112 Street: 103 Avenue to Jasper Avenue S 111 Street: 103 Avenue to Jasper Avenue T 100 Avenue: 116 Street to 119 Street U 103A Avenue: 116 Street to 112 Street U 103A Avenue: 116 Street to 112 Street V 121 Street: 103 Avenue to 102 Avenue W 103 Avenue: 124 Street to 121 Street EXISTING BIKE ROUTE X 105 Avenue: 119 Street connecting to Downtown Edmonton Y 106 Avenue: 124 Street to 121 Street Z 102 Avenue: 129 Street connecting to Downtown Edmonton D 121 Street to 119 Street C Railtown Park to High Level Bridge R River Valley Road NW connecting to Groat Road NW M Victoria Park Road connecting to Groat Road NW M Victoria Park Road connecting to Groat Road NW M Victoria Park Road connecting to Groat Road NW M 121 Street: 106 Avenue to 104 Avenue PROPOSED BIKE ROUTE ii 100 Avenue: 121 Street to 117 Street iii 100 Avenue: 121 Street to 117 Street iii 100 Avenue: 121 Street to 117 Street iii 100 Avenue: 121 Street to 117 Street iii 100 Avenue: 121 Street to 117 Street iii 100 Avenue: 121 Street to 117 Street iii 100 Avenue: 121 Street to 117 Street iii 100 Avenue: 121 Street to 117 Street iii 100 Avenue: 121 Street to 117 Street iii 100 Avenue: 121 Street to 117 Street iii 100 Avenue: 121 Street to 117 Street iii 100 Avenue: 121 Street to 117 Street iii 100 Avenue: 121 Street to 117 Street iii 100 Avenue: 121 Street to 117 Street iii 100 Avenue: 121 Street to 117 Street iii 100 Avenue: 117 Street to 117 Street iii 100 Avenue: 117 Street io 117 Street iii	E	
G 110 Street: Jasper Avenue to 97 Avenue H 100 Avenue: 121 Street to 116 Street J 97 Avenue: 111 Street to 110 Street J 102 Avenue: 121 Street to 111 Street PROPOSED ONE-WAY ROAD K 102 Avenue: 124 Street to 121 Street L 98 Avenue: 112 Street to 111 Street M 118 Street: 104 Avenue to 100 Avenue N 117 Street: 104 Avenue to 100 Avenue O 112 Street: Jasper Avenue to 98 Avenue P 103 Avenue: 121 Street to 111 Street G 98 Avenue: 111 Street to 110 Street R 112 Street: 103 Avenue to Jasper Avenue S 111 Street: 103 Avenue to Jasper Avenue T 100 Avenue: 116 Street to 112 Street U 103A Avenue: 116 Street to 112 Street U 103A Avenue: 116 Street to 112 Street V 121 Street: 103 Avenue to 102 Avenue W 103 Avenue: 119 Street connecting to Downtown Edmonton Y 106 Avenue: 124 Street to 121 Street EXISTING BIKE ROUTE X 105 Avenue: 129 Street connecting to Downtown Edmonton Y 106 Avenue: 129 Street connecting to Downtown Edmonton D 121 Street to 119 Street C Railtown Park to High Level Bridge R Railtown Park to MacEwan Univeristy River Valley Road NW connecting to Groat Road NW F Victoria Park Road connecting to Groat Road NW H Victoria Park Road connecting to Groat Road NW H Victoria Park Road connecting to Groat Road NW H Victoria Park Road connecting to Groat Road NW H Victoria Park Road connecting to Groat Road NW H Victoria Park Road connecting to Groat Road NW H Victoria Park Road connecting to Groat Road NW H Victoria Park Road connecting to Groat Road NW H Victoria Park Road connecting to Groat Road NW H Victoria Park Road connecting to Groat Road NW H Victoria Park Road connecting to Groat Road NW H Victoria Park Road connecting to Groat Road NW H Victoria Park Road connecting to Groat Road NW H Victoria Park Road connecting to Groat Road NW H Victoria Park Road connecting to Groat Road NW H Victoria Park Road connecting to Groat Road NW H Victoria Park Road connecting to Groat Road NW H Victoria Park Road connecting to Groat Road NW H Victoria Park Road connecting to Groat Road NW H Victoria Park Road connecting to Groat	_	
H 100 Avenue: 121 Street to 116 Street J 97 Avenue: 121 Street to 110 Street J 102 Avenue: 121 Street to 111 Street PROPOSED ONE-WAY ROAD K 102 Avenue: 122 Street to 121 Street L 98 Avenue: 122 Street to 121 Street M 118 Street: 104 Avenue to 100 Avenue N 117 Street: 104 Avenue to 100 Avenue O 112 Street: Jasper Avenue to 98 Avenue P 103 Avenue: 121 Street to 111 Street G 98 Avenue: 111 Street to 110 Street R 112 Street: 103 Avenue to Jasper Avenue S 111 Street: 103 Avenue to Jasper Avenue T 100 Avenue: 116 Street to 110 Street U 103A Avenue: 116 Street to 110 Street U 103A Avenue: 116 Street to 112 Street U 103 Avenue: 124 Street to 121 Street EXISTING BIKE ROUTE X 105 Avenue: 124 Street to 121 Street EXISTING BIKE ROUTE X 106 Avenue: 124 Street to 121 Street 2 102 Avenue: 124 Street to 111 Street aa 100 Avenue: 109 Street connecting to Downtown Edmonton 101 Avenue: 109 Street connecting to Downtown Edmonton 2 102 Avenue: 109 Street connecting to Downtown Edmonton 3 121 Street to 119 Street C Railtown Park to High Level Bridge Railtown Park to MacEwan Univeristy Railtown Park Road connecting to Groat Road NW 4 Victoria Park Road connecting to Groat Road NW M Victoria Park Road connecting to Groat Road NW M Victoria Park Road NW connecting to Groat Road NW H 121 Street: 106 Avenue to 104 Avenue PROPOSED BIKE ROUTE ii 100 Avenue: 117 Street to 117 Street iii 100 Avenue: 117 Street to 117 Street iii 100 Avenue: 117 Street to 110 Street kk 121 Street: 104 Avenue to Jou Avenue 112 Street: 105 Avenue to 99 Avenue 111 Street: 104 Avenue to 100 Avenue 112 Street: 105 Avenue to 99 Avenue 99 Avenue: 111 Street to 110 Street 97 Avenue: 111 Street to 111 Street 97 Avenue: 111 Street to 110 Street		·
197 Avenue: 111 Street to 110 Street	_	· .
PROPOSED ONE-WAY ROAD K 102 Avenue: 124 Street to 121 Street L 98 Avenue: 112 Street to 111 Street M 118 Street: 104 Avenue to 100 Avenue N 117 Street: 104 Avenue to 100 Avenue O 112 Street: Jasper Avenue to 98 Avenue P 103 Avenue: 121 Street to 111 Street R 112 Street: 103 Avenue to Jasper Avenue S 111 Street: 103 Avenue to Jasper Avenue T 100 Avenue: 116 Street to 110 Street U 103A Avenue: 116 Street to 112 Street U 103A Avenue: 116 Street to 112 Street V 121 Street: 103 Avenue to 102 Avenue W 103 Avenue: 124 Street to 121 Street EXISTING BIKE ROUTE X 105 Avenue: 119 Street connecting to Downtown Edmonton Y 106 Avenue: 124 Street to 121 Street Z 102 Avenue: 124 Street to 111 Street aa 100 Avenue: 109 Street connecting to Downtown Edmonton bb 121 Street to 119 Street CR Railtown Park to High Level Bridge dd Railtown Park to MacEwan Univeristy ee River Valley Road NW connecting to Groat Road NW ff Victoria Park Road connecting to Groat Road NW and High Level Bridge gg River Valley Road NW connecting to Groat Road NW hh 121 Street: 106 Avenue to 104 Avenue PROPOSED BIKE ROUTE ii 100 Avenue: 121 Street to 117 Street jj 100 Avenue: 121 Street to 119 Street kk 121 Street: 104 Avenue to 104 Avenue PROPOSED BIKE ROUTE iii 100 Avenue: 117 Street to 119 Street kk 121 Street: 104 Avenue to Jasper Avenue III 118 Street: 104 Avenue to Jasper Avenue III 118 Street: 104 Avenue to 99 Avenue 1112 Street: 105 Avenue to 99 Avenue 1112 Street: 105 Avenue to 99 Avenue 1111 Street: 99 Avenue to 97 Avenue 1111 Street: 99 Avenue to 97 Avenue 1111 Street: 99 Avenue to 97 Avenue		
PROPOSED ONE-WAY ROAD K 102 Avenue: 124 Street to 121 Street L 98 Avenue: 112 Street to 111 Street M 118 Street: 104 Avenue to 100 Avenue N 117 Street: 104 Avenue to 100 Avenue O 112 Street: Jasper Avenue to 98 Avenue P 103 Avenue: 121 Street to 111 Street R 112 Street: 103 Avenue to Jasper Avenue S 111 Street: 103 Avenue to Jasper Avenue T 100 Avenue: 116 Street to 109 Street U 103A Avenue: 116 Street to 112 Street U 103A Avenue: 116 Street to 112 Street V 121 Street: 103 Avenue to Jasper Avenue W 103 Avenue: 124 Street to 121 Street EXISTING BIKE ROUTE X 105 Avenue: 119 Street connecting to Downtown Edmonton Y 106 Avenue: 124 Street to 121 Street Z 102 Avenue: 124 Street to 111 Street aa 100 Avenue: 109 Street connecting to Downtown Edmonton bb 121 Street to 119 Street C Railtown Park to High Level Bridge dd Railtown Park to High Level Bridge dd Railtown Park to MacEwan Univeristy ee River Valley Road NW connecting to Groat Road NW ff Victoria Park Road connecting to Groat Road NW hh 121 Street: 106 Avenue to 104 Avenue PROPOSED BIKE ROUTE ii 100 Avenue: 121 Street to 117 Street iii 100 Avenue: 121 Street to 117 Street iii 100 Avenue: 121 Street to 117 Street iii 100 Avenue: 121 Street to 109 Street kk 121 Street: 104 Avenue to Jasper Avenue III 118 Street: 104 Avenue to Jasper Avenue III 118 Street: 105 Avenue to 99 Avenue III 118 Street: 105 Avenue to 109 Street III 118 Street: 105 Avenue to 109 Street III 118 Street: 105 Avenue to 109 Street III 118 Street: 105 Avenue to 109 Avenue III 118 Street: 105 Avenue to 109 Avenue III 118 Street: 105 Avenue to 109 Street		
K 102 Avenue: 124 Street to 121 Street L 98 Avenue: 112 Street to 111 Street M 118 Street: 104 Avenue to 100 Avenue N 117 Street: 104 Avenue to 100 Avenue O 112 Street: Jasper Avenue to 98 Avenue P 103 Avenue: 121 Street to 111 Street Q 98 Avenue: 111 Street to 110 Street R 112 Street: 103 Avenue to Jasper Avenue S 111 Street: 103 Avenue to Jasper Avenue T 100 Avenue: 116 Street to 109 Street U 103A Avenue: 116 Street to 112 Street V 121 Street: 103 Avenue to 102 Avenue W 103 Avenue: 124 Street to 121 Street EXISTING BIKE ROUTE X 105 Avenue: 119 Street connecting to Downtown Edmonton Y 106 Avenue: 124 Street to 111 Street Z 102 Avenue: 124 Street to 111 Street CC Railtown Park to High Level Bridge dd Railtown Park to MacEwan Univeristy ee River Valley Road NW connecting to Groat Road NW ff Victoria Park Road connecting to Groat Road NW hh 121 Street: 106 Avenue to 104 Avenue PROPOSED BIKE ROUTE ii 100 Avenue: 121 Street to 117 Street iii 100 Avenue: 121 Street to 117 Street iii 100 Avenue: 121 Street to 117 Street iii 100 Avenue: 121 Street to 109 Street iii 100 Avenue: 121 Street to 117 Street iii 100 Avenue: 121 Street to 117 Street iii 100 Avenue: 121 Street to 117 Street iii 100 Avenue: 117 Street to 109 Street kk 121 Street: 104 Avenue to Jasper Avenue iii 118 Street: 104 Avenue to Jasper Avenue iii 118 Street: 104 Avenue to 99 Avenue iii 118 Street: 104 Avenue to 99 Avenue iii 118 Street: 105 Avenue to 99 Avenue iii 118 Street: 104 Avenue to 99 Avenue iii 118 Street: 105 Avenue to 99 Avenue iii 118 Street: 105 Avenue to 99 Avenue iii 111 Street: 105 Avenue to 99 Avenue iiii 99 Avenue: 111 Street to 111 Street iiiii 100 Avenue: 111 Street to 111 Street iiiiiiiiiiiiiiiiiiiiiiiiiiiiiiiiii	J	
M 118 Street: 104 Avenue to 100 Avenue N 117 Street: 104 Avenue to 100 Avenue N 117 Street: 104 Avenue to 100 Avenue O 112 Street: Jasper Avenue to 98 Avenue P 103 Avenue: 121 Street to 111 Street Q 98 Avenue: 111 Street to 110 Street R 112 Street: 103 Avenue to Jasper Avenue S 111 Street: 103 Avenue to Jasper Avenue T 100 Avenue: 116 Street to 109 Street U 103A Avenue: 116 Street to 112 Street V 121 Street: 103 Avenue to 102 Avenue W 103 Avenue: 124 Street to 121 Street EXISTING BIKE ROUTE X 105 Avenue: 119 Street connecting to Downtown Edmonton Y 106 Avenue: 124 Street to 121 Street Z 102 Avenue: 124 Street to 111 Street aa 100 Avenue: 109 Street connecting to Downtown Edmonton bb 121 Street to 119 Street C Railtown Park to High Level Bridge dd Railtown Park to MacEwan Univeristy ee River Valley Road NW connecting to Groat Road NW ff Victoria Park Road connecting to Groat Road NW hh 121 Street: 106 Avenue to 104 Avenue PROPOSED BIKE ROUTE ii 100 Avenue: 121 Street to 117 Street iii 100 Avenue: 121 Street to 109 Street kk 121 Street: 104 Avenue to 104 Avenue PROPOSED BIKE ROUTE iii 105 Avenue: 117 Street to 109 Street kk 121 Street: 104 Avenue to 99 Avenue iii 118 Street: 104 Avenue to 99 Avenue iii 118 Street: 105 Avenue to 99 Avenue iii 118 Street: 104 Avenue to 99 Avenue iii 118 Street: 105 Avenue to 99 Avenue iii 99 Avenue: 111 Street to 1109 Street		
M 118 Street: 104 Avenue to 100 Avenue N 117 Street: 104 Avenue to 100 Avenue O 112 Street: Jasper Avenue to 98 Avenue P 103 Avenue: 121 Street to 111 Street Q 98 Avenue: 111 Street to 110 Street R 112 Street: 103 Avenue to Jasper Avenue S 111 Street: 103 Avenue to Jasper Avenue T 100 Avenue: 116 Street to 109 Street U 103A Avenue: 116 Street to 112 Street V 121 Street: 103 Avenue to 102 Avenue W 103 Avenue: 124 Street to 121 Street EXISTING BIKE ROUTE X 105 Avenue: 124 Street to 121 Street Z 102 Avenue: 124 Street to 111 Street Z 100 Avenue: 109 Street connecting to Downtown Edmonton Y 106 Avenue: 109 Street connecting to Downtown Edmonton D 121 Street to 119 Street C Railtown Park to High Level Bridge D River Valley Road NW connecting to Groat Road NW F Victoria Park Road connecting to Groat Road NW H 121 Street: 106 Avenue to 104 Avenue PROPOSED BIKE ROUTE ii 100 Avenue: 121 Street to 117 Street iii 100 Avenue: 121 Street to 119 Street III Street: 106 Avenue to 104 Avenue PROPOSED BIKE ROUTE iii 100 Avenue: 117 Street to 119 Street III 18 Street: 104 Avenue to Jasper Avenue III 18 Street: 104 Avenue to Jasper Avenue III 118 Street: 105 Avenue to 99 Avenue IIII Street: 105 Avenue to 99 Avenue		
N 117 Street: 104 Avenue to 100 Avenue O 112 Street: Jasper Avenue to 98 Avenue P 103 Avenue: 121 Street to 111 Street Q 98 Avenue: 111 Street to 110 Street R 112 Street: 103 Avenue to Jasper Avenue S 111 Street: 103 Avenue to Jasper Avenue T 100 Avenue: 116 Street to 109 Street U 103A Avenue: 116 Street to 112 Street V 121 Street: 103 Avenue to 102 Avenue W 103 Avenue: 124 Street to 121 Street EXISTING BIKE ROUTE X 105 Avenue: 119 Street to 121 Street Z 102 Avenue: 124 Street to 121 Street Z 102 Avenue: 124 Street to 111 Street aa 100 Avenue: 109 Street connecting to Downtown Edmonton bb 121 Street to 119 Street cc Railtown Park to High Level Bridge dd Railtown Park to MacEwan Univeristy ee River Valley Road NW connecting to Groat Road NW ff Victoria Park Road connecting to Groat Road NW hh 121 Street: 106 Avenue to 104 Avenue PROPOSED BIKE ROUTE ii 100 Avenue: 121 Street to 117 Street jj 100 Avenue: 117 Street to 109 Street kk 121 Street: 104 Avenue to Jasper Avenue II 118 Street: 104 Avenue to Jasper Avenue II 118 Street: 104 Avenue to Jasper Avenue III Street: 105 Avenue to 99 Avenue III Street: 99 Avenue to 99 Avenue III Street: 99 Avenue to 97 Avenue III Street: 99 Avenue to 111 Street III Street: 105 Avenue to 99 Avenue III Street: 111 Street to 111 Street III Street: 105 Avenue to 99 Avenue		
112 Street: Jasper Avenue to 98 Avenue P 103 Avenue: 121 Street to 111 Street Q 98 Avenue: 111 Street to 110 Street R 112 Street: 103 Avenue to Jasper Avenue S 111 Street: 103 Avenue to Jasper Avenue T 100 Avenue: 116 Street to 109 Street U 103A Avenue: 116 Street to 112 Street V 121 Street: 103 Avenue to 102 Avenue W 103 Avenue: 124 Street to 121 Street EXISTING BIKE ROUTE X 105 Avenue: 119 Street connecting to Downtown Edmonton Y 106 Avenue: 124 Street to 121 Street Z 102 Avenue: 124 Street to 111 Street aa 100 Avenue: 109 Street connecting to Downtown Edmonton bb 121 Street to 119 Street cc Railtown Park to High Level Bridge dd Railtown Park to High Level Bridge River Valley Road NW connecting to Groat Road NW ff Victoria Park Road connecting to Groat Road NW and High Level Bridge gg River Valley Road NW connecting to Groat Road NW hh 121 Street: 106 Avenue to 104 Avenue PROPOSED BIKE ROUTE ii 100 Avenue: 121 Street to 117 Street iii 100 Avenue: 121 Street to 119 Street lii 100 Avenue: 117 Street to 109 Street kk 121 Street: 104 Avenue to Jasper Avenue III 118 Street: 104 Avenue to 99 Avenue nn 112 Street: 105 Avenue to 99 Avenue nn 112 Street: 105 Avenue to 99 Avenue nn 115 Street: 105 Avenue to 97 Avenue 99 Avenue: 111 Street to 111 Street	М	
P 103 Avenue: 121 Street to 111 Street Q 98 Avenue: 111 Street to 110 Street R 112 Street: 103 Avenue to Jasper Avenue S 111 Street: 103 Avenue to Jasper Avenue T 100 Avenue: 116 Street to 109 Street U 103A Avenue: 116 Street to 112 Street V 121 Street: 103 Avenue to 102 Avenue W 103 Avenue: 124 Street to 121 Street EXISTING BIKE ROUTE X 105 Avenue: 119 Street connecting to Downtown Edmonton Y 106 Avenue: 124 Street to 121 Street Z 102 Avenue: 124 Street to 111 Street aa 100 Avenue: 109 Street connecting to Downtown Edmonton bb 121 Street to 119 Street cc Railtown Park to High Level Bridge dd Railtown Park to High Level Bridge River Valley Road NW connecting to Groat Road NW ff Victoria Park Road connecting to Groat Road NW and High Level Bridge gg River Valley Road NW connecting to Groat Road NW hh 121 Street: 106 Avenue to 104 Avenue PROPOSED BIKE ROUTE ii 100 Avenue: 117 Street to 117 Street iii 100 Avenue: 117 Street to 109 Street kk 121 Street: 104 Avenue to Jasper Avenue III 118 Street: 104 Avenue to 99 Avenue nn 112 Street: 105 Avenue to 99 Avenue nn 115 Street: 99 Avenue to 97 Avenue 99 Avenue: 111 Street to 111 Street pp 97 Avenue: 111 Street to 119 Street		117 Street: 104 Avenue to 100 Avenue
98 Avenue: 111 Street to 110 Street R 112 Street: 103 Avenue to Jasper Avenue S 111 Street: 103 Avenue to Jasper Avenue T 100 Avenue: 116 Street to 109 Street U 103A Avenue: 116 Street to 112 Street V 121 Street: 103 Avenue to 102 Avenue W 103 Avenue: 124 Street to 121 Street EXISTING BIKE ROUTE X 105 Avenue: 119 Street connecting to Downtown Edmonton Y 106 Avenue: 124 Street to 121 Street Z 102 Avenue: 124 Street to 111 Street aa 100 Avenue: 109 Street connecting to Downtown Edmonton bb 121 Street to 119 Street cc Railtown Park to High Level Bridge dd Railtown Park to MacEwan Univeristy ee River Valley Road NW connecting to Groat Road NW ff Victoria Park Road connecting to Groat Road NW and High Level Bridge River Valley Road NW connecting to Groat Road NW 121 Street: 106 Avenue to 104 Avenue PROPOSED BIKE ROUTE ii 100 Avenue: 121 Street to 117 Street jj 100 Avenue: 117 Street to 109 Street kk 121 Street: 104 Avenue to Jasper Avenue III Street: 104 Avenue to 99 Avenue 112 Street: 105 Avenue to 99 Avenue 111 Street: 99 Avenue to 99 Avenue 111 Street: 99 Avenue: 111 Street 110 99 Avenue: 111 Street to 111 Street		112 Street: Jasper Avenue to 98 Avenue
R 112 Street: 103 Avenue to Jasper Avenue S 111 Street: 103 Avenue to Jasper Avenue T 100 Avenue: 116 Street to 109 Street U 103A Avenue: 116 Street to 112 Street V 121 Street: 103 Avenue to 102 Avenue W 103 Avenue: 124 Street to 121 Street EXISTING BIKE ROUTE X 105 Avenue: 119 Street connecting to Downtown Edmonton Y 106 Avenue: 124 Street to 121 Street Z 102 Avenue: 124 Street to 111 Street aa 100 Avenue: 109 Street connecting to Downtown Edmonton bb 121 Street to 119 Street CC Railtown Park to High Level Bridge dd Railtown Park to MacEwan Univeristy ee River Valley Road NW connecting to Groat Road NW ff Victoria Park Road connecting to Groat Road NW hh 121 Street: 106 Avenue to 104 Avenue PROPOSED BIKE ROUTE ii 100 Avenue: 121 Street to 117 Street jj 100 Avenue: 121 Street to 109 Street kk 121 Street: 104 Avenue to Jasper Avenue iii 18 Street: 104 Avenue to 99 Avenue 111 Street: 99 Avenue to 99 Avenue 111 Street: 99 Avenue to 99 Avenue 110 Street: 111 Street to 111 Street 110 Py Avenue: 111 Street to 111 Street	Р	103 Avenue: 121 Street to 111 Street
T 100 Avenue: 116 Street to 109 Street U 103A Avenue: 116 Street to 109 Street V 121 Street: 103 Avenue to 102 Avenue W 103 Avenue: 124 Street to 121 Street EXISTING BIKE ROUTE X 105 Avenue: 119 Street connecting to Downtown Edmonton Y 106 Avenue: 124 Street to 121 Street Z 102 Avenue: 124 Street to 111 Street aa 100 Avenue: 109 Street connecting to Downtown Edmonton bb 121 Street to 119 Street cc Railtown Park to High Level Bridge dd Railtown Park to MacEwan Univeristy ee River Valley Road NW connecting to Groat Road NW ff Victoria Park Road connecting to Groat Road NW hh 121 Street: 106 Avenue to 104 Avenue PROPOSED BIKE ROUTE ii 100 Avenue: 121 Street to 117 Street jj 100 Avenue: 117 Street to 109 Street kk 121 Street: 104 Avenue to Jasper Avenue III Street: 105 Avenue to 99 Avenue nn 112 Street: 105 Avenue to 99 Avenue 100 99 Avenue: 111 Street to 109 Street 101 Street: 111 Street to 111 Street 101 97 Avenue: 111 Street to 111 Street 102 99 Avenue: 111 Street to 109 Street 103 97 Avenue: 111 Street to 109 Street	Q	98 Avenue: 111 Street to 110 Street
T 100 Avenue: 116 Street to 109 Street U 103A Avenue: 116 Street to 112 Street V 121 Street: 103 Avenue to 102 Avenue W 103 Avenue: 124 Street to 121 Street EXISTING BIKE ROUTE X 105 Avenue: 119 Street connecting to Downtown Edmonton Y 106 Avenue: 124 Street to 121 Street Z 102 Avenue: 124 Street to 121 Street aa 100 Avenue: 109 Street connecting to Downtown Edmonton bb 121 Street to 119 Street cc Railtown Park to High Level Bridge dd Railtown Park to MacEwan Univeristy ee River Valley Road NW connecting to Groat Road NW ff Victoria Park Road connecting to Groat Road NW hh 121 Street: 106 Avenue to 104 Avenue PROPOSED BIKE ROUTE ii 100 Avenue: 117 Street to 117 Street li 100 Avenue: 117 Street to 109 Street kk 121 Street: 104 Avenue to Jasper Avenue II 118 Street: 105 Avenue to 99 Avenue nn 112 Street: 105 Avenue to 99 Avenue 99 Avenue: 111 Street to 111 Street pp 97 Avenue: 111 Street to 110 Street	R	112 Street: 103 Avenue to Jasper Avenue
U 103A Avenue: 116 Street to 112 Street V 121 Street: 103 Avenue to 102 Avenue W 103 Avenue: 124 Street to 121 Street EXISTING BIKE ROUTE X 105 Avenue: 119 Street connecting to Downtown Edmonton Y 106 Avenue: 124 Street to 121 Street Z 102 Avenue: 124 Street to 111 Street aa 100 Avenue: 109 Street connecting to Downtown Edmonton bb 121 Street to 119 Street cc Railtown Park to High Level Bridge dd Railtown Park to MacEwan Univeristy ee River Valley Road NW connecting to Groat Road NW ff Victoria Park Road connecting to Groat Road NW hh 121 Street: 106 Avenue to 104 Avenue PROPOSED BIKE ROUTE ii 100 Avenue: 117 Street to 117 Street jj 100 Avenue: 117 Street to 109 Street kk 121 Street: 104 Avenue to Jasper Avenue II 118 Street: 105 Avenue to 99 Avenue nn 112 Street: 105 Avenue to 99 Avenue 99 Avenue: 111 Street to 111 Street pp 97 Avenue: 111 Street to 109 Street	S	111 Street: 103 Avenue to Jasper Avenue
121 Street: 103 Avenue to 102 Avenue W 103 Avenue: 124 Street to 121 Street EXISTING BIKE ROUTE X 105 Avenue: 119 Street connecting to Downtown Edmonton Y 106 Avenue: 124 Street to 121 Street Z 102 Avenue: 124 Street to 111 Street aa 100 Avenue: 109 Street connecting to Downtown Edmonton bb 121 Street to 119 Street cc Railtown Park to High Level Bridge dd Railtown Park to MacEwan Univeristy ee River Valley Road NW connecting to Groat Road NW ff Victoria Park Road connecting to Groat Road NW and High Level Bridge gg River Valley Road NW connecting to Groat Road NW hh 121 Street: 106 Avenue to 104 Avenue PROPOSED BIKE ROUTE ii 100 Avenue: 121 Street to 117 Street jj 100 Avenue: 121 Street to 109 Street kk 121 Street: 104 Avenue to Jasper Avenue II 118 Street: 104 Avenue to 99 Avenue nm 112 Street: 105 Avenue to 99 Avenue 99 Avenue: 112 Street to 111 Street pp 97 Avenue: 111 Street to 109 Street	Т	100 Avenue: 116 Street to 109 Street
EXISTING BIKE ROUTE X 105 Avenue: 119 Street connecting to Downtown Edmonton Y 106 Avenue: 124 Street to 121 Street Z 102 Avenue: 124 Street to 111 Street aa 100 Avenue: 109 Street connecting to Downtown Edmonton bb 121 Street to 119 Street cc Railtown Park to High Level Bridge dd Railtown Park to MacEwan Univeristy ee River Valley Road NW connecting to Groat Road NW ff Victoria Park Road connecting to Groat Road NW and High Level Bridge gg River Valley Road NW connecting to Groat Road NW hh 121 Street: 106 Avenue to 104 Avenue PROPOSED BIKE ROUTE ii 100 Avenue: 121 Street to 117 Street jj 100 Avenue: 117 Street to 109 Street kk 121 Street: 104 Avenue to Jasper Avenue II 118 Street: 104 Avenue to 99 Avenue nm 112 Street: 105 Avenue to 99 Avenue oo 99 Avenue: 112 Street to 111 Street pp 97 Avenue: 111 Street to 109 Street	U	103A Avenue: 116 Street to 112 Street
EXISTING BIKE ROUTE X 105 Avenue: 119 Street connecting to Downtown Edmonton Y 106 Avenue: 124 Street to 121 Street Z 102 Avenue: 129 Street connecting to Downtown Edmonton bb 121 Street to 119 Street cc Railtown Park to High Level Bridge dd Railtown Park to MacEwan Univeristy ee River Valley Road NW connecting to Groat Road NW ff Victoria Park Road connecting to Groat Road NW and High Level Bridge gg River Valley Road NW connecting to Groat Road NW hh 121 Street: 106 Avenue to 104 Avenue PROPOSED BIKE ROUTE ii 100 Avenue: 121 Street to 117 Street jj 100 Avenue: 117 Street to 109 Street kk 121 Street: 104 Avenue to Jasper Avenue III Street: 105 Avenue to 99 Avenue nm 112 Street: 105 Avenue to 97 Avenue 99 Avenue: 112 Street to 111 Street pp 97 Avenue: 111 Street to 109 Street	V	121 Street: 103 Avenue to 102 Avenue
X 105 Avenue: 119 Street connecting to Downtown Edmonton Y 106 Avenue: 124 Street to 121 Street Z 102 Avenue: 124 Street to 111 Street aa 100 Avenue: 109 Street connecting to Downtown Edmonton bb 121 Street to 119 Street cc Railtown Park to High Level Bridge dd Railtown Park to MacEwan Univeristy ee River Valley Road NW connecting to Groat Road NW ff Victoria Park Road connecting to Groat Road NW and High Level Bridge gg River Valley Road NW connecting to Groat Road NW hh 121 Street: 106 Avenue to 104 Avenue PROPOSED BIKE ROUTE ii 100 Avenue: 121 Street to 117 Street jj 100 Avenue: 117 Street to 109 Street kk 121 Street: 104 Avenue to Jasper Avenue III 18 Street: 104 Avenue to 99 Avenue nn 112 Street: 105 Avenue to 97 Avenue 99 Avenue: 112 Street to 111 Street pp 97 Avenue: 111 Street to 109 Street	W	103 Avenue: 124 Street to 121 Street
Y 106 Avenue: 124 Street to 121 Street Z 102 Avenue: 124 Street to 111 Street aa 100 Avenue: 109 Street connecting to Downtown Edmonton bb 121 Street to 119 Street cc Railtown Park to High Level Bridge dd Railtown Park to MacEwan Univeristy ee River Valley Road NW connecting to Groat Road NW ff Victoria Park Road connecting to Groat Road NW and High Level Bridge gg River Valley Road NW connecting to Groat Road NW 121 Street: 106 Avenue to 104 Avenue PROPOSED BIKE ROUTE ii 100 Avenue: 121 Street to 117 Street jj 100 Avenue: 117 Street to 109 Street kk 121 Street: 104 Avenue to Jasper Avenue II 118 Street: 104 Avenue to 99 Avenue nm 112 Street: 105 Avenue to 99 Avenue 111 Street: 99 Avenue to 97 Avenue 112 Street: 111 Street to 111 Street 115 Proposed Street 115 Proposed Street 116 Proposed Street 117 Street to 111 Street 118 Proposed Street 119 Proposed Street 119 Proposed Street 110 Proposed Street 110 Proposed Street		EXISTING BIKE ROUTE
2 102 Avenue: 124 Street to 111 Street aa 100 Avenue: 109 Street connecting to Downtown Edmonton bb 121 Street to 119 Street cc Railtown Park to High Level Bridge dd Railtown Park to MacEwan Univeristy ee River Valley Road NW connecting to Groat Road NW ff Victoria Park Road connecting to Groat Road NW and High Level Bridge gg River Valley Road NW connecting to Groat Road NW hh 121 Street: 106 Avenue to 104 Avenue PROPOSED BIKE ROUTE ii 100 Avenue: 121 Street to 117 Street jj 100 Avenue: 117 Street to 109 Street kk 121 Street: 104 Avenue to Jasper Avenue II 118 Street: 104 Avenue to 99 Avenue nm 112 Street: 105 Avenue to 99 Avenue 99 Avenue: 112 Street to 111 Street pp 97 Avenue: 111 Street to 109 Street	Χ	105 Avenue: 119 Street connecting to Downtown Edmonton
100 Avenue: 109 Street connecting to Downtown Edmonton bb 121 Street to 119 Street cc Railtown Park to High Level Bridge dd Railtown Park to MacEwan Univeristy ee River Valley Road NW connecting to Groat Road NW ff Victoria Park Road connecting to Groat Road NW and High Level Bridge gg River Valley Road NW connecting to Groat Road NW hh 121 Street: 106 Avenue to 104 Avenue PROPOSED BIKE ROUTE ii 100 Avenue: 121 Street to 117 Street jj 100 Avenue: 117 Street to 109 Street kk 121 Street: 104 Avenue to Jasper Avenue II 118 Street: 104 Avenue to 99 Avenue nn 112 Street: 105 Avenue to 99 Avenue 99 Avenue: 112 Street to 111 Street pp 97 Avenue: 111 Street to 109 Street	Υ	106 Avenue: 124 Street to 121 Street
Railtown Park to High Level Bridge Railtown Park to MacEwan Univeristy River Valley Road NW connecting to Groat Road NW ff Victoria Park Road connecting to Groat Road NW and High Level Bridge River Valley Road NW connecting to Groat Road NW hh 121 Street: 106 Avenue to 104 Avenue PROPOSED BIKE ROUTE ii 100 Avenue: 121 Street to 117 Street jj 100 Avenue: 117 Street to 109 Street kk 121 Street: 104 Avenue to Jasper Avenue II 118 Street: 104 Avenue to 99 Avenue nm 112 Street: 105 Avenue to 99 Avenue 99 Avenue: 112 Street to 111 Street pp 97 Avenue: 111 Street to 109 Street	Z	102 Avenue: 124 Street to 111 Street
Railtown Park to High Level Bridge Railtown Park to MacEwan Univeristy River Valley Road NW connecting to Groat Road NW Figure Valley Road NW connecting to Groat Road NW and High Level Bridge River Valley Road NW connecting to Groat Road NW River Valley Road NW connecting to Groat Road NW 121 Street: 106 Avenue to 104 Avenue PROPOSED BIKE ROUTE II 100 Avenue: 121 Street to 117 Street IJ 100 Avenue: 117 Street to 109 Street Ikk 121 Street: 104 Avenue to Jasper Avenue II 118 Street: 104 Avenue to 100 Avenue 112 Street: 105 Avenue to 99 Avenue 111 Street: 99 Avenue to 97 Avenue 112 Street: 112 Street to 111 Street 113 Proposed Prop	aa	100 Avenue: 109 Street connecting to Downtown Edmonton
Railtown Park to MacEwan University ee River Valley Road NW connecting to Groat Road NW ff Victoria Park Road connecting to Groat Road NW and High Level Bridge gg River Valley Road NW connecting to Groat Road NW hh 121 Street: 106 Avenue to 104 Avenue PROPOSED BIKE ROUTE ii 100 Avenue: 121 Street to 117 Street jj 100 Avenue: 117 Street to 109 Street kk 121 Street: 104 Avenue to Jasper Avenue Il 118 Street: 104 Avenue to 100 Avenue nm 112 Street: 105 Avenue to 99 Avenue nn 111 Street: 99 Avenue to 97 Avenue oo 99 Avenue: 112 Street to 111 Street pp 97 Avenue: 111 Street to 109 Street	bb	121 Street to 119 Street
River Valley Road NW connecting to Groat Road NW ff Victoria Park Road connecting to Groat Road NW and High Level Bridge gg River Valley Road NW connecting to Groat Road NW hh 121 Street: 106 Avenue to 104 Avenue PROPOSED BIKE ROUTE ii 100 Avenue: 121 Street to 117 Street jj 100 Avenue: 117 Street to 109 Street kk 121 Street: 104 Avenue to Jasper Avenue Il 118 Street: 104 Avenue to 100 Avenue nm 112 Street: 105 Avenue to 99 Avenue nn 111 Street: 99 Avenue to 97 Avenue 99 Avenue: 112 Street to 111 Street pp 97 Avenue: 111 Street to 109 Street	СС	Railtown Park to High Level Bridge
ff Victoria Park Road connecting to Groat Road NW and High Level Bridge gg River Valley Road NW connecting to Groat Road NW hh 121 Street: 106 Avenue to 104 Avenue PROPOSED BIKE ROUTE ii 100 Avenue: 121 Street to 117 Street jj 100 Avenue: 117 Street to 109 Street kk 121 Street: 104 Avenue to Jasper Avenue II 118 Street: 104 Avenue to 100 Avenue nm 112 Street: 105 Avenue to 99 Avenue nn 111 Street: 99 Avenue to 97 Avenue 99 Avenue: 112 Street to 111 Street pp 97 Avenue: 111 Street to 109 Street	dd	Railtown Park to MacEwan Univeristy
River Valley Road NW connecting to Groat Road NW hh 121 Street: 106 Avenue to 104 Avenue PROPOSED BIKE ROUTE ii 100 Avenue: 121 Street to 117 Street jj 100 Avenue: 117 Street to 109 Street kk 121 Street: 104 Avenue to Jasper Avenue Il 118 Street: 104 Avenue to 100 Avenue nm 112 Street: 105 Avenue to 99 Avenue nn 111 Street: 99 Avenue to 97 Avenue oo 99 Avenue: 112 Street to 111 Street pp 97 Avenue: 111 Street to 109 Street	ee	River Valley Road NW connecting to Groat Road NW
hh 121 Street: 106 Avenue to 104 Avenue PROPOSED BIKE ROUTE ii 100 Avenue: 121 Street to 117 Street jj 100 Avenue: 117 Street to 109 Street kk 121 Street: 104 Avenue to Jasper Avenue Il 118 Street: 104 Avenue to 100 Avenue nm 112 Street: 105 Avenue to 99 Avenue nn 111 Street: 99 Avenue to 97 Avenue oo 99 Avenue: 112 Street to 111 Street pp 97 Avenue: 111 Street to 109 Street	ff	Victoria Park Road connecting to Groat Road NW and High Level Bridge
PROPOSED BIKE ROUTE ii 100 Avenue: 121 Street to 117 Street jj 100 Avenue: 117 Street to 109 Street kk 121 Street: 104 Avenue to Jasper Avenue Il 118 Street: 104 Avenue to 100 Avenue nm 112 Street: 105 Avenue to 99 Avenue nn 111 Street: 99 Avenue to 97 Avenue oo 99 Avenue: 112 Street to 111 Street pp 97 Avenue: 111 Street to 109 Street	gg	River Valley Road NW connecting to Groat Road NW
ii 100 Avenue: 121 Street to 117 Street jj 100 Avenue: 117 Street to 109 Street kk 121 Street: 104 Avenue to Jasper Avenue ll 118 Street: 104 Avenue to 100 Avenue mm 112 Street: 105 Avenue to 99 Avenue nn 111 Street: 99 Avenue to 97 Avenue oo 99 Avenue: 112 Street to 111 Street pp 97 Avenue: 111 Street to 109 Street	hh	121 Street: 106 Avenue to 104 Avenue
iji 100 Avenue: 117 Street to 109 Street kk 121 Street: 104 Avenue to Jasper Avenue 118 Street: 104 Avenue to 100 Avenue 119 Street: 105 Avenue to 99 Avenue 110 Street: 99 Avenue to 97 Avenue 111 Street: 99 Avenue to 97 Avenue 112 Street to 111 Street 113 Street to 111 Street 114 Street to 109 Street		PROPOSED BIKE ROUTE
kk 121 Street: 104 Avenue to Jasper Avenue 118 Street: 104 Avenue to 100 Avenue 112 Street: 105 Avenue to 99 Avenue 111 Street: 99 Avenue to 97 Avenue 110 99 Avenue: 112 Street to 111 Street 111 Street: 111 Street to 109 Street	ii	100 Avenue: 121 Street to 117 Street
118 Street: 104 Avenue to 100 Avenue 112 Street: 105 Avenue to 99 Avenue 111 Street: 99 Avenue to 97 Avenue 112 Street to 111 Street 113 Street to 111 Street 114 Street to 109 Street	jj	100 Avenue: 117 Street to 109 Street
nn 112 Street: 105 Avenue to 99 Avenue nn 111 Street: 99 Avenue to 97 Avenue oo 99 Avenue: 112 Street to 111 Street pp 97 Avenue: 111 Street to 109 Street	kk	121 Street: 104 Avenue to Jasper Avenue
111 Street: 99 Avenue to 97 Avenue oo 99 Avenue: 112 Street to 111 Street pp 97 Avenue: 111 Street to 109 Street	II	118 Street: 104 Avenue to 100 Avenue
99 Avenue: 112 Street to 111 Street pp 97 Avenue: 111 Street to 109 Street	mm	112 Street: 105 Avenue to 99 Avenue
pp 97 Avenue: 111 Street to 109 Street	nn	111 Street: 99 Avenue to 97 Avenue
101.0	00	99 Avenue: 112 Street to 111 Street
qq 104 Avenue: 121 Street to 118 Street (LRT Scope)	рр	97 Avenue: 111 Street to 109 Street
	qq	104 Avenue: 121 Street to 118 Street (LRT Scope)











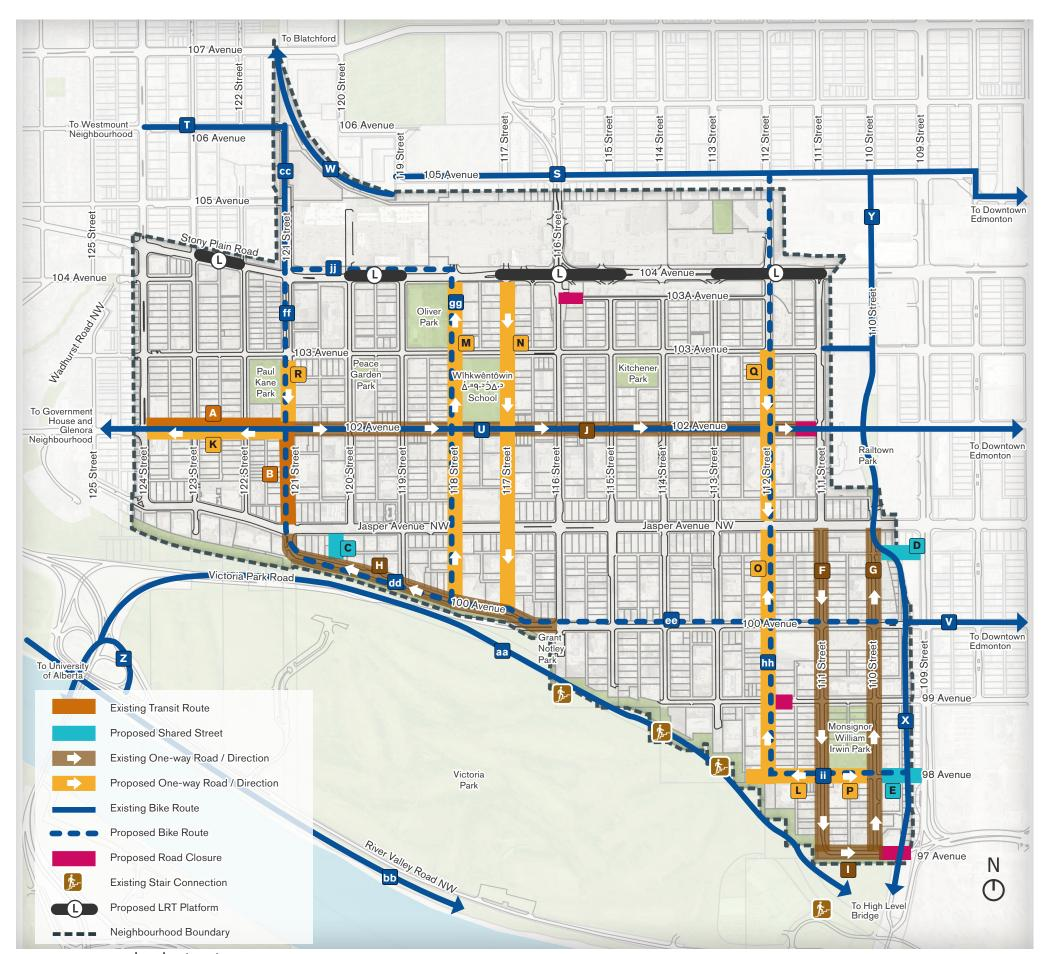
	LOCATION
	EXISTING TRANSIT ROUTE
Α	102 Avenue: 124 Street to 121 Street
В	121 Street: 102 Avenue to Jasper Avenue
	PROPOSED SHARED STREET
С	100 Avenue to Jasper Avenue
D	110 Street to Railtown Park
Е	98 Avenue: 110 Street to Railtown Park
	EXISTING ONE-WAY ROAD
F	111 Street: Jasper Avenue to 97 Avenue
G	110 Street: Jasper Avenue to 97 Avenue
Н	100 Avenue: 121 Street to 116 Street
I	97 Avenue: 111 Street to 110 Street
J	102 Avenue: 121 Street to 111 Street
	PROPOSED ONE-WAY ROAD
K	102 Avenue: 124 Street to 121 Street
L	98 Avenue: 112 Street to 111 Street
М	118 Street: 104 Avenue to 100 Avenue
N	117 Street: 104 Avenue to 100 Avenue
0	112 Street: Jasper Avenue to 98 Avenue
Р	103 Avenue: 121 Street to 111 Street
Q	98 Avenue: 111 Street to 110 Street
R	112 Street: 103 Avenue to Jasper Avenue
S	111 Street: 103 Avenue to Jasper Avenue
Т	103A Avenue: 116 Street to 112 Street
U	121 Street: 103 Avenue to 102 Avenue
V	103 Avenue: 124 Street to 121 Street
	EXISTING BIKE ROUTE
W	105 Avenue: 119 Street connecting to Downtown Edmonton
Χ	106 Avenue: 124 Street to 121 Street
Υ	102 Avenue: 124 Street to 111 Street
Z	100 Avenue: 109 Street connecting to Downtown Edmonton
aa	121 Street to 119 Street
bb	Railtown Park to High Level Bridge
СС	Railtown Park to MacEwan Univeristy
dd	River Valley Road NW connecting to Groat Road NW
ee	Victoria Park Road connecting to Groat Road NW and High Level Bridge
ff	River Valley Road NW connecting to Groat Road NW
gg	121 Street: 106 Avenue to 104 Avenue
	PROPOSED BIKE ROUTE
hh	100 Avenue: 121 Street to 117 Street
ii	100 Avenue: 117 Street to 109 Street
jj	121 Street: 104 Avenue to Jasper Avenue
kk	118 Street: 104 Avenue to 100 Avenue
II	112 Street: 105 Avenue to 98 Avenue
mm	98 Avenue: 112 Street to Railtown Park
nn	104 Avenue: 121 Street to 118 Street (LRT Scope)











	LOCATION
	EXISTING TRANSIT ROUTE
Α	102 Avenue: 124 Street to 121 Street
В	121 Street: 102 Avenue to Jasper Avenue
	PROPOSED SHARED STREET
С	100 Avenue to Jasper Avenue
D	110 Street to Railtown Park
Е	98 Avenue: 110 Street to Railtown Park
	EXISTING ONE-WAY ROAD
F	111 Street: Jasper Avenue to 97 Avenue
G	110 Street: Jasper Avenue to 97 Avenue
Н	100 Avenue: 121 Street to 116 Street
I	97 Avenue: 111 Street to 110 Street
J	102 Avenue: 121 Street to 111 Street
	PROPOSED ONE-WAY ROAD
K	102 Avenue: 124 Street to 121 Street
L	98 Avenue: 112 Street to 111 Street
М	118 Street: 104 Avenue to 100 Avenue
N	117 Street: 104 Avenue to 100 Avenue
0	112 Street: Jasper Avenue to 98 Avenue
Р	98 Avenue: 111 Street to 110 Street
Q	112 Street: 103 Avenue to Jasper Avenue
R	121 Street: 103 Avenue to 102 Avenue
	EXISTING BIKE ROUTE
S	105 Avenue: 119 Street connecting to Downtown Edmonton
T	106 Avenue: 124 Street to 121 Street
U	102 Avenue: 124 Street to 111 Street
V	100 Avenue: 109 Street connecting to Downtown Edmonton
W	121 Street to 119 Street
Χ	Railtown Park to High Level Bridge
Υ	Railtown Park to MacEwan Univeristy
Z	River Valley Road NW connecting to Groat Road NW
aa	Victoria Park Road connecting to Groat Road NW and High Level Bridge
bb	River Valley Road NW connecting to Groat Road NW
сс	121 Street: 106 Avenue to 104 Avenue
	PROPOSED BIKE ROUTE
dd	100 Avenue: 121 Street to 117 Street
ee	100 Avenue: 117 Street to 109 Street
ff	121 Street: 104 Avenue to Jasper Avenue
99	118 Street: 104 Avenue to 100 Avenue
hh	112 Street: 105 Avenue to 98 Avenue
ii	98 Avenue: 112 Street to Railtown Park
jj	104 Avenue: 121 Street to 118 Street (LRT Scope)

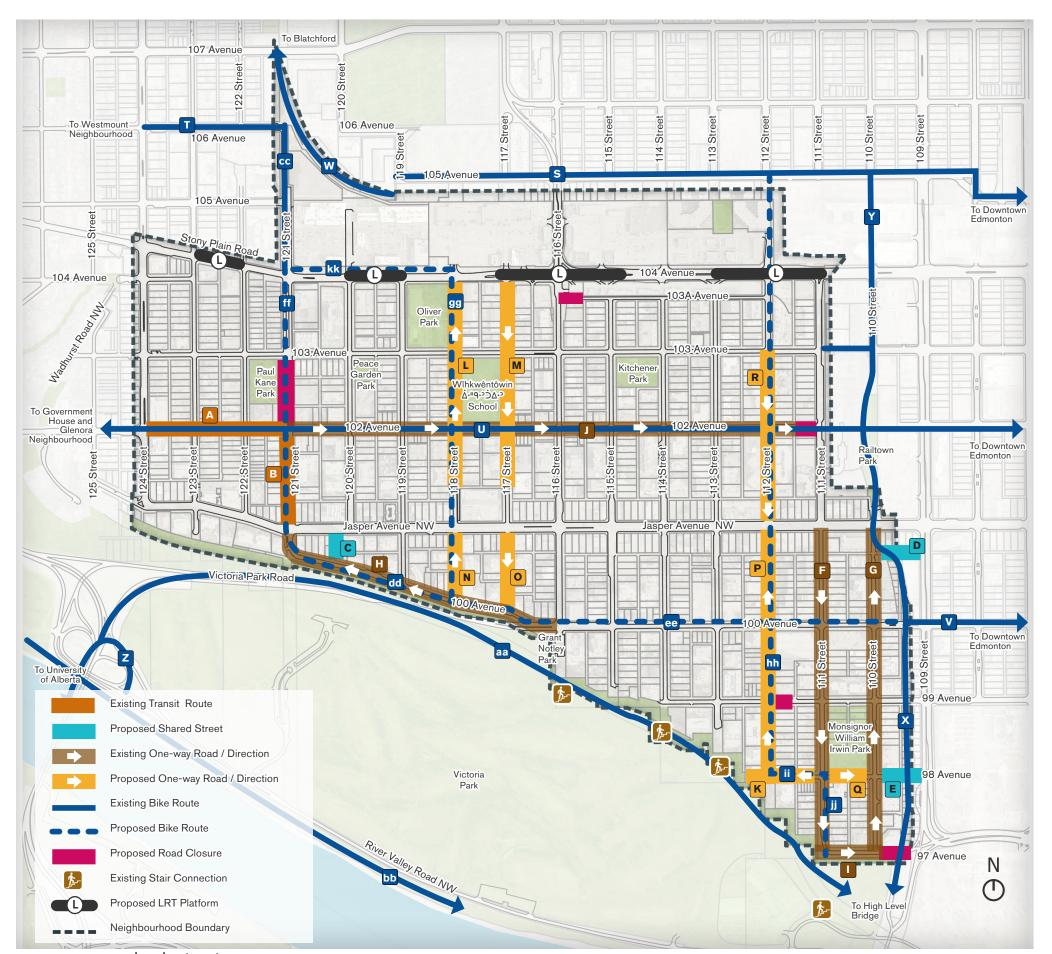
Map 7: Mobility Network Map - Scenario 5











	LOCATION
	LOCATION
	EXISTING TRANSIT ROUTE
Α	102 Avenue: 124 Street to 121 Street
В	121 Street: 102 Avenue to Jasper Avenue
	PROPOSED SHARED STREET
С	100 Avenue to Jasper Avenue
D	110 Street to Railtown Park
E	98 Avenue: 110 Street to Railtown Park
	EXISTING ONE-WAY ROAD
F	111 Street: Jasper Avenue to 97 Avenue
G	110 Street: Jasper Avenue to 97 Avenue
Н	100 Avenue: 121 Street to 116 Street
I	97 Avenue: 111 Street to 110 Street
J	102 Avenue: 121 Street to 111 Street
	PROPOSED ONE-WAY ROAD
K	98 Avenue: 112 Street to 111 Street
L	118 Street: 104 Avenue to Alley
М	117 Street: 104 Avenue to Alley
N	118 Street: Jasper Avenue to 100 Avenue
0	117 Street: Jasper Avenue to 100 Avenue
Р	112 Street: Jasper Avenue to 98 Avenue
Q	98 Avenue: 111 Street to 110 Street
R	112 Street: 103 Avenue to Jasper Avenue
	EXISTING BIKE ROUTE
S	105 Avenue: 119 Street connecting to Downtown Edmonton
Т	106 Avenue: 124 Street to 121 Street
U	102 Avenue: 124 Street to 111 Street
V	100 Avenue: 109 Street connecting to Downtown Edmonton
W	121 Street to 119 Street
Χ	Railtown Park to High Level Bridge
Υ	Railtown Park to MacEwan Univeristy
Z	River Valley Road NW connecting to Groat Road NW
aa	Victoria Park Road connecting to Groat Road NW and High Level Bridge
bb	River Valley Road NW connecting to Groat Road NW
СС	121 Street: 106 Avenue to 104 Avenue
	PROPOSED BIKE ROUTE
dd	100 Avenue: 121 Street to 117 Street
ee	100 Avenue: 117 Street to 109 Street
ff	121 Street: 104 Avenue to Jasper Avenue
gg	118 Street: 104 Avenue to 100 Avenue
hh	112 Street: 105 Avenue to 98 Avenue
ii	98 Avenue: 112 Street to 111 Street
 jj	111 Street: 98 Avenue to 97 Avenue
	= 501. 50 / 1101140
kk	104 Avenue: 121 Street to 118 Street (LRT Scope)

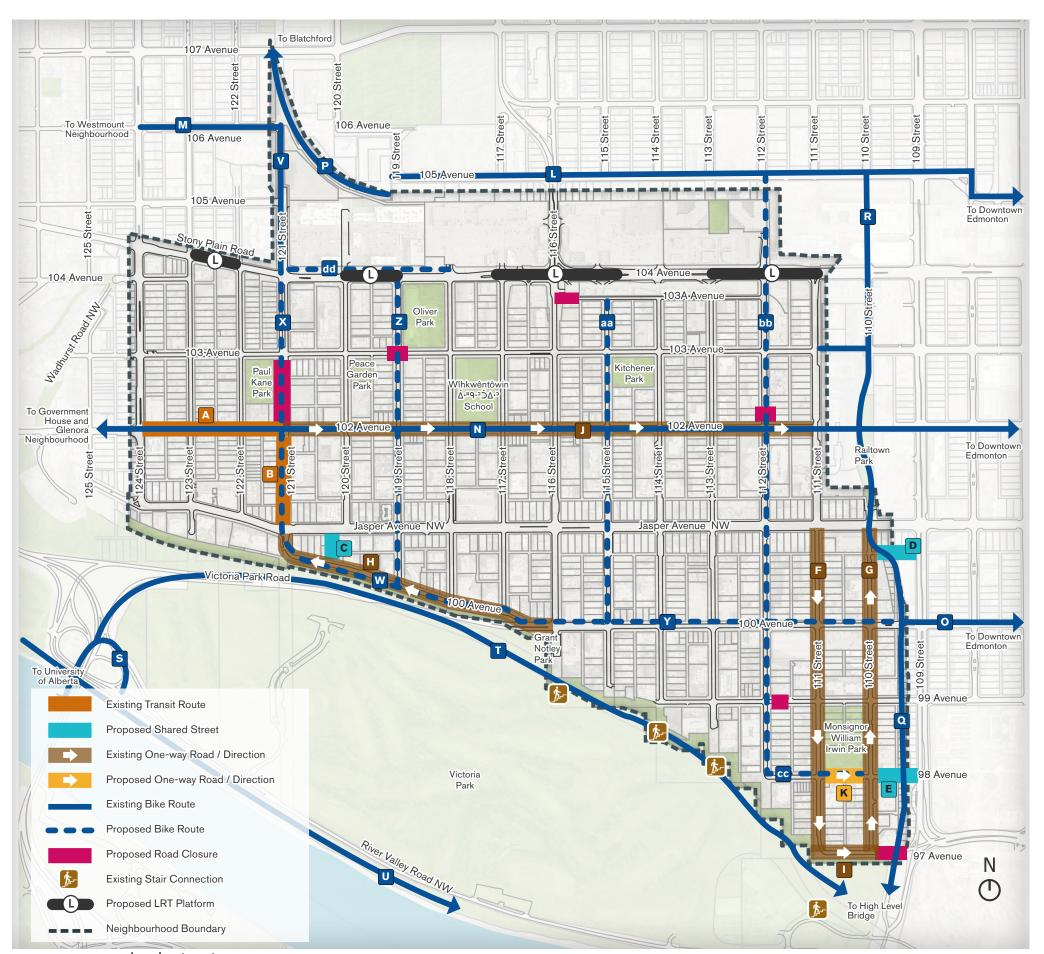
Map 8: Mobility Network Map - Scenario 6









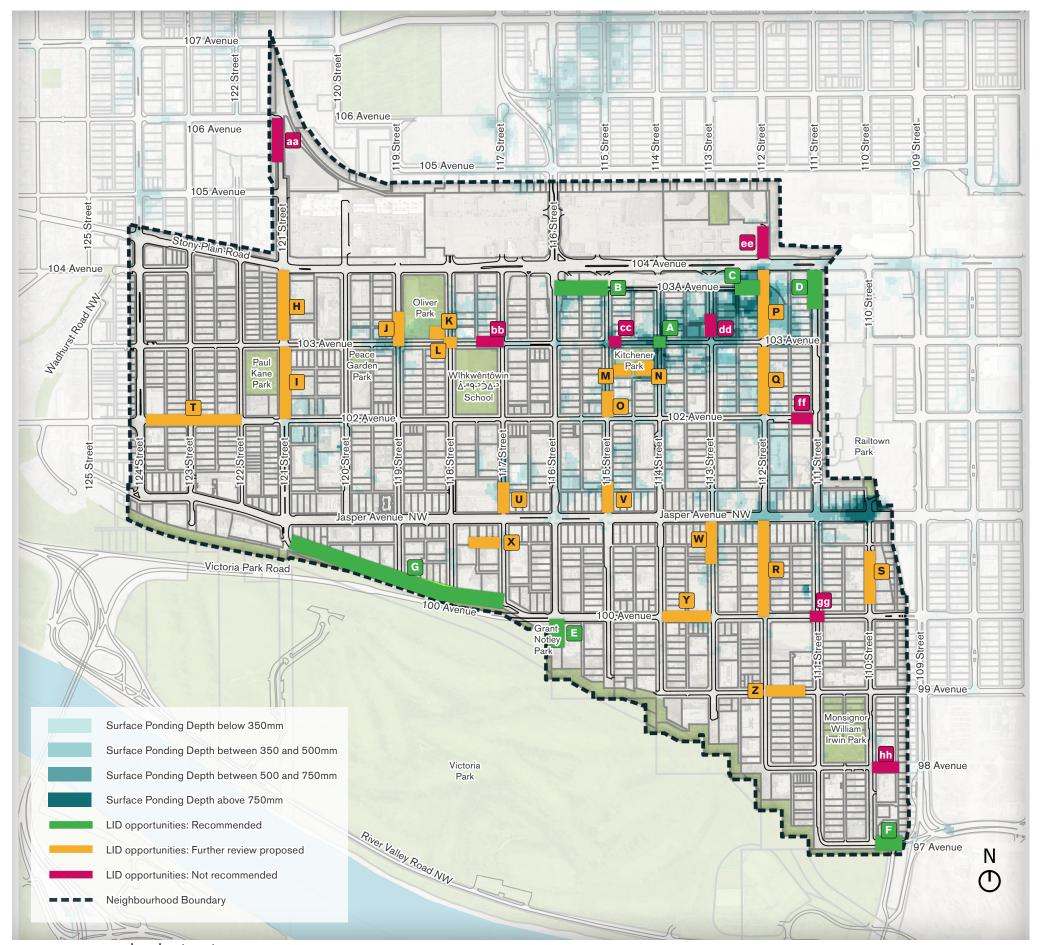


EXISTING TRANSIT ROUTE A 102 Avenue: 124 Street to 121 Street B 121 Street: 102 Avenue to Jasper Avenue PROPOSED SHARED STREET C 100 Avenue to Jasper Avenue D 110 Street to Railtown Park E 98 Avenue: 110 Street to Railtown Park EXISTING ONE-WAY ROAD F 111 Street: Jasper Avenue to 97 Avenue G 110 Street: Jasper Avenue to 97 Avenue H 100 Avenue: 121 Street to 116 Street J 102 Avenue: 111 Street to 110 Street J 102 Avenue: 121 Street to 111 Street PROPOSED ONE-WAY ROAD K 98 Avenue: 111 Street to 110 Street L 105 Avenue: 119 Street connecting to Downtown Edmonton M 106 Avenue: 124 Street to 111 Street N 102 Avenue: 124 Street to 111 Street O 100 Avenue: 109 Street connecting to Downtown Edmonton P 121 Street to 119 Street Q Railtown Park to High Level Bridge R Railtown Park to MacEwan Univeristy S River Valley Road NW connecting to Groat Road NW T Victoria Park Road connecting to Groat Road NW V 121 Street: 106 Avenue: 107 Street Y 121 Street: 106 Avenue: 109 Street 2 119 Street: 104 Avenue to 104 Avenue PROPOSED BIKE ROUTE W 100 Avenue: 121 Street to 117 Street X 100 Avenue: 121 Street to 117 Street X 101 Avenue: 117 Street to 118 Street Y 121 Street: 104 Avenue to Jasper Avenue Z 119 Street: 104 Avenue to Jasper Avenue B 115 Street: 105 Avenue to 98 Avenue CC 98 Avenue: 111 Street to 118 Street (LRT Scope)		LOCATION
PROPOSED SHARED STREET C 100 Avenue to Jasper Avenue D 110 Street to Railtown Park E 98 Avenue: 110 Street to Railtown Park EXISTING ONE-WAY ROAD F 111 Street: Jasper Avenue to 97 Avenue G 110 Street: Jasper Avenue to 97 Avenue H 100 Avenue: 121 Street to 116 Street J 97 Avenue: 111 Street to 110 Street J 102 Avenue: 121 Street to 111 Street PROPOSED ONE-WAY ROAD K 98 Avenue: 111 Street to 110 Street EXISTING BIKE ROUTE L 105 Avenue: 124 Street to 121 Street N 102 Avenue: 124 Street to 121 Street N 102 Avenue: 124 Street to 121 Street N 102 Avenue: 124 Street to 111 Street Q Railtown Park to High Level Bridge R Railtown Park to MacEwan Univeristy S River Valley Road NW connecting to Groat Road NW T Victoria Park Road connecting to Groat Road NW V 121 Street: 106 Avenue to 104 Avenue PROPOSED BIKE ROUTE W 100 Avenue: 121 Street to 117 Street X 100 Avenue: 121 Street to 117 Street U River Valley Road NW connecting to Groat Road NW V 121 Street: 105 Avenue to 104 Avenue PROPOSED BIKE ROUTE W 100 Avenue: 121 Street to 117 Street X 100 Avenue: 121 Street to 119 Street Y 121 Street: 104 Avenue to 104 Avenue PROPOSED BIKE ROUTE U 105 Street: 105 Avenue to Jasper Avenue Z 119 Street: 104 Avenue to Jasper Avenue D 112 Street: 105 Avenue to 100 Avenue		EXISTING TRANSIT ROUTE
PROPOSED SHARED STREET C 100 Avenue to Jasper Avenue D 110 Street to Railtown Park E 98 Avenue: 110 Street to Railtown Park EXISTING ONE-WAY ROAD F 111 Street: Jasper Avenue to 97 Avenue G 110 Street: Jasper Avenue to 97 Avenue H 100 Avenue: 121 Street to 116 Street J 97 Avenue: 111 Street to 110 Street J 102 Avenue: 121 Street to 111 Street PROPOSED ONE-WAY ROAD K 98 Avenue: 111 Street to 110 Street EXISTING BIKE ROUTE L 105 Avenue: 124 Street to 121 Street N 102 Avenue: 124 Street to 121 Street N 102 Avenue: 124 Street to 121 Street O 100 Avenue: 109 Street connecting to Downtown Edmonton P 121 Street to 119 Street Q Railtown Park to High Level Bridge R Railtown Park to High Level Bridge R Railtown Park to MacEwan Univeristy S River Valley Road NW connecting to Groat Road NW T Victoria Park Road connecting to Groat Road NW V 121 Street: 106 Avenue to 104 Avenue PROPOSED BIKE ROUTE W 100 Avenue: 121 Street to 117 Street X 100 Avenue: 121 Street to 119 Street Y 121 Street: 104 Avenue to 104 Avenue 2 119 Street: 104 Avenue to Jasper Avenue 2 119 Street: 104 Avenue to Jasper Avenue 2 119 Street: 105 Avenue to 98 Avenue 0 98 Avenue: 112 Street to 110 Street	А	102 Avenue: 124 Street to 121 Street
C 100 Avenue to Jasper Avenue D 110 Street to Railtown Park E 98 Avenue: 110 Street to Railtown Park EXISTING ONE-WAY ROAD F 111 Street: Jasper Avenue to 97 Avenue G 110 Street: Jasper Avenue to 97 Avenue H 100 Avenue: 121 Street to 116 Street J 97 Avenue: 111 Street to 110 Street J 102 Avenue: 121 Street to 111 Street PROPOSED ONE-WAY ROAD K 98 Avenue: 111 Street to 110 Street EXISTING BIKE ROUTE L 105 Avenue: 124 Street to 121 Street N 102 Avenue: 124 Street to 111 Street N 102 Avenue: 124 Street to 111 Street O 100 Avenue: 109 Street connecting to Downtown Edmonton P 121 Street to 119 Street Q Railtown Park to High Level Bridge R Railtown Park to High Level Bridge R Railtown Park to MacEwan Univeristy S River Valley Road NW connecting to Groat Road NW T Victoria Park Road connecting to Groat Road NW V 121 Street: 106 Avenue to 104 Avenue PROPOSED BIKE ROUTE W 100 Avenue: 121 Street to 117 Street X 100 Avenue: 121 Street to 109 Street Y 121 Street: 104 Avenue to 104 Avenue 2 119 Street: 104 Avenue to Jasper Avenue 2 119 Street: 104 Avenue to Jasper Avenue 3 115 Street: 105 Avenue to 100 Avenue 4 bb 112 Street: 105 Avenue to 98 Avenue 5 cc 98 Avenue: 112 Street to 110 Street	В	121 Street: 102 Avenue to Jasper Avenue
D 110 Street to Railtown Park E 98 Avenue: 110 Street to Railtown Park EXISTING ONE-WAY ROAD F 111 Street: Jasper Avenue to 97 Avenue G 110 Street: Jasper Avenue to 97 Avenue H 100 Avenue: 121 Street to 116 Street J 97 Avenue: 111 Street to 110 Street J 102 Avenue: 121 Street to 111 Street PROPOSED ONE-WAY ROAD K 98 Avenue: 111 Street to 110 Street EXISTING BIKE ROUTE L 105 Avenue: 124 Street to 111 Street N 102 Avenue: 124 Street to 121 Street N 102 Avenue: 124 Street to 121 Street N 102 Avenue: 109 Street connecting to Downtown Edmonton P 121 Street to 119 Street Q Railtown Park to High Level Bridge R Railtown Park to MacEwan Univeristy S River Valley Road NW connecting to Groat Road NW T Victoria Park Road connecting to Groat Road NW And High Level Bridge U River Valley Road NW connecting to Groat Road NW 121 Street: 106 Avenue to 104 Avenue PROPOSED BIKE ROUTE W 100 Avenue: 121 Street to 117 Street X 100 Avenue: 121 Street to 119 Street Y 121 Street: 104 Avenue to 109 Street Y 121 Street: 104 Avenue to 109 Street Y 121 Street: 104 Avenue to 100 Avenue aa 115 Street: 104 Avenue to 100 Avenue bb 112 Street: 105 Avenue to 100 Avenue		PROPOSED SHARED STREET
E 98 Avenue: 110 Street to Railtown Park EXISTING ONE-WAY ROAD F 111 Street: Jasper Avenue to 97 Avenue G 110 Street: Jasper Avenue to 97 Avenue H 100 Avenue: 121 Street to 116 Street J 102 Avenue: 121 Street to 110 Street PROPOSED ONE-WAY ROAD K 98 Avenue: 111 Street to 110 Street EXISTING BIKE ROUTE L 105 Avenue: 119 Street connecting to Downtown Edmonton M 106 Avenue: 124 Street to 121 Street N 102 Avenue: 129 Street connecting to Downtown Edmonton M 106 Avenue: 109 Street connecting to Downtown Edmonton P 121 Street to 119 Street Q Railtown Park to High Level Bridge R Railtown Park to MacEwan Univeristy S River Valley Road NW connecting to Groat Road NW T Victoria Park Road connecting to Groat Road NW V 121 Street: 106 Avenue to 104 Avenue PROPOSED BIKE ROUTE W 100 Avenue: 121 Street to 117 Street X 100 Avenue: 121 Street to 119 Street Y 121 Street: 104 Avenue to Jasper Avenue Z 119 Street: 104 Avenue to Jasper Avenue aa 115 Street: 103 Avenue to 100 Avenue bb 112 Street: 105 Avenue to 98 Avenue cc 98 Avenue: 112 Street to 110 Street	С	100 Avenue to Jasper Avenue
EXISTING ONE-WAY ROAD F 111 Street: Jasper Avenue to 97 Avenue G 110 Street: Jasper Avenue to 97 Avenue H 100 Avenue: 121 Street to 116 Street J 97 Avenue: 111 Street to 110 Street J 102 Avenue: 121 Street to 111 Street PROPOSED ONE-WAY ROAD K 98 Avenue: 111 Street to 110 Street EXISTING BIKE ROUTE L 105 Avenue: 119 Street connecting to Downtown Edmonton M 106 Avenue: 124 Street to 121 Street N 102 Avenue: 129 Street connecting to Downtown Edmonton P 121 Street to 119 Street Q Railtown Park to High Level Bridge R Railtown Park to MacEwan Univeristy S River Valley Road NW connecting to Groat Road NW T Victoria Park Road connecting to Groat Road NW V 121 Street: 106 Avenue to 104 Avenue PROPOSED BIKE ROUTE W 100 Avenue: 121 Street to 117 Street X 100 Avenue: 121 Street to 119 Street Y 121 Street: 104 Avenue to 109 Street Y 121 Street: 104 Avenue to Jasper Avenue Z 119 Street: 104 Avenue to 100 Avenue aa 115 Street: 103 Avenue to 100 Avenue bb 112 Street: 105 Avenue to 98 Avenue cc 98 Avenue: 112 Street to 110 Street	D	110 Street to Railtown Park
F 111 Street: Jasper Avenue to 97 Avenue G 110 Street: Jasper Avenue to 97 Avenue H 100 Avenue: 121 Street to 116 Street I 97 Avenue: 111 Street to 110 Street J 102 Avenue: 121 Street to 111 Street PROPOSED ONE-WAY ROAD K 98 Avenue: 111 Street to 110 Street EXISTING BIKE ROUTE L 105 Avenue: 119 Street connecting to Downtown Edmonton M 106 Avenue: 124 Street to 121 Street N 102 Avenue: 124 Street to 111 Street O 100 Avenue: 109 Street connecting to Downtown Edmonton P 121 Street to 119 Street Q Railtown Park to High Level Bridge R Railtown Park to MacEwan Univeristy S River Valley Road NW connecting to Groat Road NW T Victoria Park Road connecting to Groat Road NW V 121 Street: 106 Avenue to 104 Avenue PROPOSED BIKE ROUTE W 100 Avenue: 117 Street to 119 Street X 100 Avenue: 121 Street to 119 Street Y 121 Street: 104 Avenue to Jasper Avenue Z 119 Street: 104 Avenue to Jasper Avenue J 115 Street: 104 Avenue to 100 Avenue a 115 Street: 105 Avenue to 98 Avenue C 98 Avenue: 112 Street to 110 Street	Е	98 Avenue: 110 Street to Railtown Park
G 110 Street: Jasper Avenue to 97 Avenue H 100 Avenue: 121 Street to 116 Street J 97 Avenue: 111 Street to 110 Street J 102 Avenue: 121 Street to 111 Street PROPOSED ONE-WAY ROAD K 98 Avenue: 111 Street to 110 Street EXISTING BIKE ROUTE L 105 Avenue: 119 Street connecting to Downtown Edmonton M 106 Avenue: 124 Street to 121 Street N 102 Avenue: 124 Street to 111 Street O 100 Avenue: 199 Street connecting to Downtown Edmonton P 121 Street to 119 Street Q Railtown Park to High Level Bridge R Railtown Park to MacEwan Univeristy S River Valley Road NW connecting to Groat Road NW T Victoria Park Road connecting to Groat Road NW V 121 Street: 106 Avenue to 104 Avenue PROPOSED BIKE ROUTE W 100 Avenue: 121 Street to 117 Street X 100 Avenue: 121 Street to 119 Street Y 121 Street: 104 Avenue to Jasper Avenue Z 119 Street: 104 Avenue to 100 Avenue aa 115 Street: 103 A Avenue to 100 Avenue bb 112 Street: 105 Avenue to 98 Avenue cc 98 Avenue: 112 Street to 110 Street		EXISTING ONE-WAY ROAD
H 100 Avenue: 121 Street to 110 Street J 7 Avenue: 111 Street to 110 Street J 102 Avenue: 121 Street to 111 Street PROPOSED ONE-WAY ROAD K 98 Avenue: 111 Street to 110 Street EXISTING BIKE ROUTE L 105 Avenue: 119 Street connecting to Downtown Edmonton M 106 Avenue: 124 Street to 121 Street N 102 Avenue: 124 Street to 111 Street O 100 Avenue: 109 Street connecting to Downtown Edmonton P 121 Street to 119 Street Q Railtown Park to High Level Bridge R Railtown Park to MacEwan Univeristy S River Valley Road NW connecting to Groat Road NW T Victoria Park Road connecting to Groat Road NW V 121 Street: 106 Avenue to 104 Avenue PROPOSED BIKE ROUTE W 100 Avenue: 121 Street to 117 Street X 100 Avenue: 117 Street to 109 Street Y 121 Street: 104 Avenue to Jasper Avenue Z 119 Street: 104 Avenue to 100 Avenue bb 112 Street: 105 Avenue to 98 Avenue cc 98 Avenue: 112 Street to 110 Street	F	111 Street: Jasper Avenue to 97 Avenue
I 97 Avenue: 111 Street to 110 Street J 102 Avenue: 121 Street to 111 Street PROPOSED ONE-WAY ROAD K 98 Avenue: 111 Street to 110 Street EXISTING BIKE ROUTE L 105 Avenue: 119 Street connecting to Downtown Edmonton M 106 Avenue: 124 Street to 121 Street N 102 Avenue: 129 Street connecting to Downtown Edmonton P 121 Street to 119 Street Q Railtown Park to High Level Bridge R Railtown Park to MacEwan Univeristy S River Valley Road NW connecting to Groat Road NW T Victoria Park Road connecting to Groat Road NW V 121 Street: 106 Avenue to 104 Avenue PROPOSED BIKE ROUTE W 100 Avenue: 121 Street to 117 Street X 100 Avenue: 117 Street to 109 Street Y 121 Street: 104 Avenue to Jasper Avenue Z 119 Street: 104 Avenue to 100 Avenue bb 112 Street: 105 Avenue to 98 Avenue cc 98 Avenue: 112 Street to 110 Street	G	110 Street: Jasper Avenue to 97 Avenue
PROPOSED ONE-WAY ROAD K 98 Avenue: 111 Street to 110 Street EXISTING BIKE ROUTE L 105 Avenue: 119 Street connecting to Downtown Edmonton M 106 Avenue: 124 Street to 121 Street N 102 Avenue: 129 Street connecting to Downtown Edmonton P 121 Street to 119 Street Q Railtown Park to High Level Bridge R Railtown Park to MacEwan Univeristy S River Valley Road NW connecting to Groat Road NW T Victoria Park Road connecting to Groat Road NW V 121 Street: 106 Avenue to 104 Avenue PROPOSED BIKE ROUTE W 100 Avenue: 121 Street to 117 Street X 100 Avenue: 117 Street to 109 Street Y 121 Street: 104 Avenue to Jasper Avenue Z 119 Street: 104 Avenue to 100 Avenue bb 112 Street: 105 Avenue to 98 Avenue cc 98 Avenue: 112 Street to 110 Street	Н	100 Avenue: 121 Street to 116 Street
PROPOSED ONE-WAY ROAD K 98 Avenue: 111 Street to 110 Street EXISTING BIKE ROUTE L 105 Avenue: 119 Street connecting to Downtown Edmonton M 106 Avenue: 124 Street to 121 Street N 102 Avenue: 124 Street to 111 Street O 100 Avenue: 109 Street connecting to Downtown Edmonton P 121 Street to 119 Street Q Railtown Park to High Level Bridge R Railtown Park to MacEwan Univeristy S River Valley Road NW connecting to Groat Road NW T Victoria Park Road connecting to Groat Road NW and High Level Bridge U River Valley Road NW connecting to Groat Road NW V 121 Street: 106 Avenue to 104 Avenue PROPOSED BIKE ROUTE W 100 Avenue: 121 Street to 117 Street X 100 Avenue: 117 Street to 109 Street Y 121 Street: 104 Avenue to Jasper Avenue Z 119 Street: 104 Avenue to 100 Avenue bb 115 Street: 105 Avenue to 98 Avenue cc 98 Avenue: 112 Street to 110 Street	ı	97 Avenue: 111 Street to 110 Street
EXISTING BIKE ROUTE L 105 Avenue: 119 Street connecting to Downtown Edmonton M 106 Avenue: 124 Street to 121 Street N 102 Avenue: 129 Street connecting to Downtown Edmonton P 121 Street to 119 Street Q Railtown Park to 119 Street R Railtown Park to High Level Bridge R Railtown Park to MacEwan Univeristy River Valley Road NW connecting to Groat Road NW T Victoria Park Road connecting to Groat Road NW W 121 Street: 106 Avenue to 104 Avenue PROPOSED BIKE ROUTE W 100 Avenue: 121 Street to 117 Street X 100 Avenue: 121 Street to 109 Street Y 121 Street: 104 Avenue to Jasper Avenue Z 119 Street: 104 Avenue to 100 Avenue bb 112 Street: 105 Avenue to 98 Avenue CC 98 Avenue: 112 Street to 110 Street	J	102 Avenue: 121 Street to 111 Street
EXISTING BIKE ROUTE L 105 Avenue: 119 Street connecting to Downtown Edmonton M 106 Avenue: 124 Street to 121 Street N 102 Avenue: 124 Street to 111 Street O 100 Avenue: 109 Street connecting to Downtown Edmonton P 121 Street to 119 Street Q Railtown Park to High Level Bridge R Railtown Park to MacEwan Univeristy S River Valley Road NW connecting to Groat Road NW T Victoria Park Road connecting to Groat Road NW and High Level Bridge U River Valley Road NW connecting to Groat Road NW V 121 Street: 106 Avenue to 104 Avenue PROPOSED BIKE ROUTE W 100 Avenue: 121 Street to 117 Street X 100 Avenue: 117 Street to 109 Street Y 121 Street: 104 Avenue to Jasper Avenue Z 119 Street: 104 Avenue to 100 Avenue bb 112 Street: 105 Avenue to 98 Avenue cc 98 Avenue: 112 Street to 110 Street		PROPOSED ONE-WAY ROAD
L 105 Avenue: 119 Street connecting to Downtown Edmonton M 106 Avenue: 124 Street to 121 Street N 102 Avenue: 124 Street to 111 Street O 100 Avenue: 109 Street connecting to Downtown Edmonton P 121 Street to 119 Street Q Railtown Park to High Level Bridge R Railtown Park to MacEwan Univeristy S River Valley Road NW connecting to Groat Road NW T Victoria Park Road connecting to Groat Road NW and High Level Bridge U River Valley Road NW connecting to Groat Road NW V 121 Street: 106 Avenue to 104 Avenue PROPOSED BIKE ROUTE W 100 Avenue: 121 Street to 117 Street X 100 Avenue: 117 Street to 109 Street Y 121 Street: 104 Avenue to Jasper Avenue Z 119 Street: 104 Avenue to 100 Avenue bb 112 Street: 105 Avenue to 98 Avenue cc 98 Avenue: 112 Street to 110 Street	K	98 Avenue: 111 Street to 110 Street
M 106 Avenue: 124 Street to 121 Street N 102 Avenue: 124 Street to 111 Street O 100 Avenue: 109 Street connecting to Downtown Edmonton P 121 Street to 119 Street Q Railtown Park to High Level Bridge R Railtown Park to MacEwan Univeristy S River Valley Road NW connecting to Groat Road NW T Victoria Park Road connecting to Groat Road NW and High Level Bridge U River Valley Road NW connecting to Groat Road NW V 121 Street: 106 Avenue to 104 Avenue PROPOSED BIKE ROUTE W 100 Avenue: 121 Street to 117 Street X 100 Avenue: 117 Street to 109 Street Y 121 Street: 104 Avenue to Jasper Avenue Z 119 Street: 104 Avenue to 100 Avenue aa 115 Street: 103A Avenue to 98 Avenue cc 98 Avenue: 112 Street to 110 Street		EXISTING BIKE ROUTE
N 102 Avenue: 124 Street to 111 Street O 100 Avenue: 109 Street connecting to Downtown Edmonton P 121 Street to 119 Street Q Railtown Park to High Level Bridge R Railtown Park to MacEwan Univeristy S River Valley Road NW connecting to Groat Road NW T Victoria Park Road connecting to Groat Road NW and High Level Bridge U River Valley Road NW connecting to Groat Road NW V 121 Street: 106 Avenue to 104 Avenue PROPOSED BIKE ROUTE W 100 Avenue: 121 Street to 117 Street X 100 Avenue: 117 Street to 109 Street Y 121 Street: 104 Avenue to Jasper Avenue Z 119 Street: 104 Avenue to 100 Avenue aa 115 Street: 103A Avenue to 100 Avenue bb 112 Street: 105 Avenue to 98 Avenue cc 98 Avenue: 112 Street to 110 Street	L	105 Avenue: 119 Street connecting to Downtown Edmonton
O 100 Avenue: 109 Street connecting to Downtown Edmonton P 121 Street to 119 Street Q Railtown Park to High Level Bridge R Railtown Park to MacEwan Univeristy S River Valley Road NW connecting to Groat Road NW T Victoria Park Road connecting to Groat Road NW and High Level Bridge U River Valley Road NW connecting to Groat Road NW V 121 Street: 106 Avenue to 104 Avenue PROPOSED BIKE ROUTE W 100 Avenue: 121 Street to 117 Street X 100 Avenue: 117 Street to 109 Street Y 121 Street: 104 Avenue to Jasper Avenue Z 119 Street: 104 Avenue to 100 Avenue aa 115 Street: 103A Avenue to 100 Avenue bb 112 Street: 105 Avenue to 98 Avenue cc 98 Avenue: 112 Street to 110 Street	М	106 Avenue: 124 Street to 121 Street
P 121 Street to 119 Street Q Railtown Park to High Level Bridge R Railtown Park to MacEwan Univeristy S River Valley Road NW connecting to Groat Road NW T Victoria Park Road connecting to Groat Road NW and High Level Bridge U River Valley Road NW connecting to Groat Road NW V 121 Street: 106 Avenue to 104 Avenue PROPOSED BIKE ROUTE W 100 Avenue: 121 Street to 117 Street X 100 Avenue: 117 Street to 109 Street Y 121 Street: 104 Avenue to Jasper Avenue Z 119 Street: 104 Avenue to 100 Avenue aa 115 Street: 103A Avenue to 100 Avenue bb 112 Street: 105 Avenue to 98 Avenue cc 98 Avenue: 112 Street to 110 Street	N	102 Avenue: 124 Street to 111 Street
Q Railtown Park to High Level Bridge R Railtown Park to MacEwan Univeristy S River Valley Road NW connecting to Groat Road NW T Victoria Park Road connecting to Groat Road NW and High Level Bridge U River Valley Road NW connecting to Groat Road NW V 121 Street: 106 Avenue to 104 Avenue PROPOSED BIKE ROUTE W 100 Avenue: 121 Street to 117 Street X 100 Avenue: 117 Street to 109 Street Y 121 Street: 104 Avenue to Jasper Avenue Z 119 Street: 104 Avenue to 100 Avenue aa 115 Street: 103A Avenue to 100 Avenue bb 112 Street: 105 Avenue to 98 Avenue cc 98 Avenue: 112 Street to 110 Street	0	100 Avenue: 109 Street connecting to Downtown Edmonton
R Railtown Park to MacEwan Univeristy S River Valley Road NW connecting to Groat Road NW T Victoria Park Road connecting to Groat Road NW and High Level Bridge U River Valley Road NW connecting to Groat Road NW V 121 Street: 106 Avenue to 104 Avenue PROPOSED BIKE ROUTE W 100 Avenue: 121 Street to 117 Street X 100 Avenue: 117 Street to 109 Street Y 121 Street: 104 Avenue to Jasper Avenue Z 119 Street: 104 Avenue to 100 Avenue aa 115 Street: 103A Avenue to 100 Avenue bb 112 Street: 105 Avenue to 98 Avenue cc 98 Avenue: 112 Street to 110 Street	Р	121 Street to 119 Street
S River Valley Road NW connecting to Groat Road NW T Victoria Park Road connecting to Groat Road NW and High Level Bridge U River Valley Road NW connecting to Groat Road NW V 121 Street: 106 Avenue to 104 Avenue PROPOSED BIKE ROUTE W 100 Avenue: 121 Street to 117 Street X 100 Avenue: 117 Street to 109 Street Y 121 Street: 104 Avenue to Jasper Avenue Z 119 Street: 104 Avenue to 100 Avenue aa 115 Street: 103A Avenue to 100 Avenue bb 112 Street: 105 Avenue to 98 Avenue cc 98 Avenue: 112 Street to 110 Street	Q	Railtown Park to High Level Bridge
T Victoria Park Road connecting to Groat Road NW and High Level Bridge U River Valley Road NW connecting to Groat Road NW V 121 Street: 106 Avenue to 104 Avenue PROPOSED BIKE ROUTE W 100 Avenue: 121 Street to 117 Street X 100 Avenue: 117 Street to 109 Street Y 121 Street: 104 Avenue to Jasper Avenue Z 119 Street: 104 Avenue to 100 Avenue aa 115 Street: 103A Avenue to 100 Avenue bb 112 Street: 105 Avenue to 98 Avenue cc 98 Avenue: 112 Street to 110 Street	R	Railtown Park to MacEwan Univeristy
U River Valley Road NW connecting to Groat Road NW V 121 Street: 106 Avenue to 104 Avenue PROPOSED BIKE ROUTE W 100 Avenue: 121 Street to 117 Street X 100 Avenue: 117 Street to 109 Street Y 121 Street: 104 Avenue to Jasper Avenue Z 119 Street: 104 Avenue to 100 Avenue aa 115 Street: 103A Avenue to 100 Avenue bb 112 Street: 105 Avenue to 98 Avenue cc 98 Avenue: 112 Street to 110 Street	S	River Valley Road NW connecting to Groat Road NW
V 121 Street: 106 Avenue to 104 Avenue PROPOSED BIKE ROUTE W 100 Avenue: 121 Street to 117 Street X 100 Avenue: 117 Street to 109 Street Y 121 Street: 104 Avenue to Jasper Avenue Z 119 Street: 104 Avenue to 100 Avenue aa 115 Street: 103A Avenue to 100 Avenue bb 112 Street: 105 Avenue to 98 Avenue cc 98 Avenue: 112 Street to 110 Street	Т	Victoria Park Road connecting to Groat Road NW and High Level Bridge
PROPOSED BIKE ROUTE W 100 Avenue: 121 Street to 117 Street X 100 Avenue: 117 Street to 109 Street Y 121 Street: 104 Avenue to Jasper Avenue Z 119 Street: 104 Avenue to 100 Avenue aa 115 Street: 103A Avenue to 100 Avenue bb 112 Street: 105 Avenue to 98 Avenue cc 98 Avenue: 112 Street to 110 Street	U	River Valley Road NW connecting to Groat Road NW
W 100 Avenue: 121 Street to 117 Street X 100 Avenue: 117 Street to 109 Street Y 121 Street: 104 Avenue to Jasper Avenue Z 119 Street: 104 Avenue to 100 Avenue aa 115 Street: 103A Avenue to 100 Avenue bb 112 Street: 105 Avenue to 98 Avenue cc 98 Avenue: 112 Street to 110 Street	V	121 Street: 106 Avenue to 104 Avenue
X 100 Avenue: 117 Street to 109 Street Y 121 Street: 104 Avenue to Jasper Avenue Z 119 Street: 104 Avenue to 100 Avenue aa 115 Street: 103A Avenue to 100 Avenue bb 112 Street: 105 Avenue to 98 Avenue cc 98 Avenue: 112 Street to 110 Street		PROPOSED BIKE ROUTE
Y 121 Street: 104 Avenue to Jasper Avenue Z 119 Street: 104 Avenue to 100 Avenue aa 115 Street: 103A Avenue to 100 Avenue bb 112 Street: 105 Avenue to 98 Avenue cc 98 Avenue: 112 Street to 110 Street	W	100 Avenue: 121 Street to 117 Street
Z 119 Street: 104 Avenue to 100 Avenue aa 115 Street: 103A Avenue to 100 Avenue bb 112 Street: 105 Avenue to 98 Avenue cc 98 Avenue: 112 Street to 110 Street	Х	100 Avenue: 117 Street to 109 Street
aa 115 Street: 103A Avenue to 100 Avenue bb 112 Street: 105 Avenue to 98 Avenue cc 98 Avenue: 112 Street to 110 Street	Υ	121 Street: 104 Avenue to Jasper Avenue
bb 112 Street: 105 Avenue to 98 Avenue cc 98 Avenue: 112 Street to 110 Street	Z	119 Street: 104 Avenue to 100 Avenue
cc 98 Avenue: 112 Street to 110 Street	aa	115 Street: 103A Avenue to 100 Avenue
	bb	112 Street: 105 Avenue to 98 Avenue
dd 104 Avenue: 121 Street to 118 Street (LRT Scope)	СС	98 Avenue: 112 Street to 110 Street
	dd	104 Avenue: 121 Street to 118 Street (LRT Scope)

Map 9: Low Impact Development (LID) Opportunities







	LID OPPORTUNITIES: RECOMMENDED
А	103 Avenue & 114 Street
В	103A Avenue between 116 Street and 115 Street
С	103A Avenue West of 112 Street
D	111 Street South of 104 Avenue
Е	116 Street South of 100 Avenue
F	97 Avenue East of 110 Street
G	100 Avenue: 121 Street to 117 Street
	LID OPPORTUNITIES: FURTHER REVIEW PROPOSED
Н	121 Street between 104 Avenue and 103 Avenue
ı	121 Street between 103 Avenue and 102 Avenue
J	119 Street North of 103 Avenue
К	Oliver Park - South-east
L	103 Avenue & 118 Street
М	Kitchener Park - West
N	Kitchener Park - Sportsfield
0	115 Street North of 102 Avenue
Р	112 Street between 104 Avenue and 103 Avenue
a	112 Street between 103 Avenue and 102 Avenue
R	112 Street between Jasper Avenue NW and 100 Avenue
S	110 Street between alley south of Jasper Avenue and 100 Avenue
Т	102 Avenue between 124 Street and 122 Street
U	117 Street North of Jasper Avenue
V	115 Street North of Jasper Avenue
W	113 Street South of Jasper Avenue
Х	Alley South of Jasper Avenue between 118 Street and 117 Street
Υ	100 Avenue between 114 Street and 113 Street
Z	99 Avenue East of 112 Street
	LID OPPORTUNITIES: NOT RECOMMENDED
aa	121 Street south of 106 Avenue
bb	103 Avenue west of 117 Street
СС	103 Avenue East of 115 Street
dd	113 Street North of 103 Avenue
ee	112 Street North of 104 Avenue
ff	102 Avenue West of 111 Street
99	111 Street and 100 Avenue
hh	98 Avenue East of 110 Street